TRANSPORTATION IMPROVEMENT PROGRAM FY 2023-2027

Municipal Reports

Dania Beach

Approved 7/14/2022

For complaints, questions or concerns about civil rights or nondiscrimination; or for special requests under the Americans with Disabilities Act, please contact: Carl Ema Title VI Coordinator at (954) 876-0052 or emac@browardmpo.org



Transportation Improvement Program Overview


The Broward Metropolitan Planning Organization (MPO)'s Transportation Improvement Program (TIP) is a five-year program that prioritizes and documents the funding of transportation improvement projects the region expects to build over the next five years. The projects include reconstruction, maintenance, and operation of major highways, arterials, and intersections; maintenance and expansion of the public transit, aviation, and port systems; construction for bicycle paths, and improvements for pedestrians within the Broward region.

The Broward MPO updates the TIP annually and the MPO Board approves the TIP in July every year. The most recently approved TIP by the Board is the FY 2023-2027 TIP. The full TIP document is available at the link

https://browardmpo.org/coreproducts/transportation-improvementprogram-tip.

To help municipal partners review and monitor projects in the TIP falling in their jurisdiction, the Broward MPO has extracted a list of projects for each municipality from the FY 2023-2027 TIP. The list presented includes projects that fall in this municipal boundary but exclude county-wide and state-wide projects. The chart to the right illustrates how project information is organized.

How to Read the Broward MPO's TIP Pages



The TIP may be revised due to changes in project status, project cost, and/or available revenues. These changes can be either a TIP amendment or an administrative modification. To download most recent Municipal TIP Report, please visit http://browarddev.dtstiptool.com/index.pl



Steps to download the most recent Municipal TIP Report:

- Step 1: Visit <u>http://browarddev.dtstiptool.com/index.pl</u>
- Step 2: Click the tab titled "Database Search"
- Step 3: Next to the "Municipality" search feature, click on the dropdown icon to scroll and select the municipality of your choice.
- Step 4: Once the desired municipality is selected, the table below will filter projects to display only those that are within the municipal boundary. **Click** the "Get Report" button above the table.
- Step 5: A window will appear on your screen where you are presented options on how you would like the information displayed. **Read** through the options and **select** the one of your choice.
- Step 6: Unselect "Cover Page"
- Step 7: **Click** the "Generate Report" button on the bottom right of the window.
- Step 8: A new button will appear on the window, titled "Download Report". **Click** this and you will be directed to a new tab with a downloadable PDF of your customized report.
- Step 9: Enjoy!

For questions please contact Christopher Restrepo at <u>restrepoc@browardmpo.org</u> or (954) 876-0061.



Section 1 - HIGHWAYS

4335791 I-595 EXPRESS LANES TOLL OPERATIONS

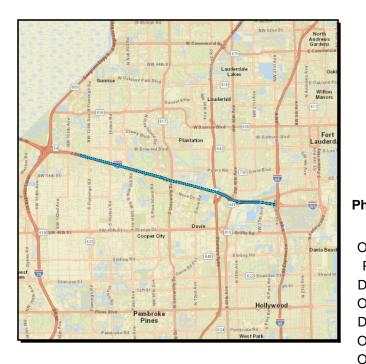


Work Summary:		TOLL CC	TOLL COLLECTION		From:				
				То:					
Lead Agency:		FDOT			0				
				MTP Pg.:	5-3				
Phase	Fund Source	2023	2024	2025	2026	2027	Total		
OPS	TOBF	320,000	320,000	320,000	320,000	320,000	1,600,000		
Total		320,000	320,000	320,000	320,000	320,000	1,600,000		

Prior Year Cost:	1,867,359
Future Year Cost:	5,877,669
Total Project Cost:	9,345,028
Project Description:	

2023-27 TIP (4-28-22)

4208093 I-595/SR-862/ P3 FROM E. OF I-75 TO W. OF I-95



Work Summary:			ANES & NSTRUCT	From:	From:			
				То:				
Lea	d Agency:	FDOT		Length:	9.815			
				MTP Pg.:	5-4			
Phase	Fund Source	2023	2024	2025	2026	2027	Total	
OPS	PKM1	223,648	232,594	241,898	251,574	261,637	1,211,351	
PE	GMR	49,000	49,000	49,000	49,000	49,000	245,000	
DSB	GFNP	44,780,391	0	0	0	0	44,780,391	
OPS	DI	638,105	3,448,941	1,134,019	873,031	897,039	6,991,135	
DSB	GMR	33,181,838	80,281,133	56,413,555	55,616,629	54,023,408	279,516,563	
OPS	DDR	7,662,797	11,547,604	15,206,315	14,630,259	14,989,336	64,036,311	
OPS	D	1,239,438	1,289,016	1,340,576	1,394,199	1,449,967	6,713,196	
OPS	GFNP	4,718,487	0	0	0	0	4,718,487	
DSB	DDR	0	0	0	2,533,891	5,917,404	8,451,295	
Total	_	92,493,704	96,848,288	74,385,363	75,348,583	77,587,791	416,663,729	

Prior Year Cost:	1,471,267,979
Future Year Cost:	2,147,521,294
Total Project Cost:	4,035,453,002
Project Description:	P3-PUBLIC PR

P3-PUBLIC PRIVATE PARTNERSHIP/RECONSTRUCTION OF I-595, INCLUDES ADDING EXPRESS LANES, ADDING AUXILIARY LANES, RAMP IMPROVEMENTS, EXTENSION OF SR-84 THROUGH TURNPIKE & SR-7 INTERCHANGE, RECONSTRUCTION OF TURNPIKE INTERCHANGE DESIGN BUILD FINANCE, MAINTAIN & OPERATE/PH58=FHP SERVICES

5



Wo	rk Summary:	RESURFAC	ING	From:			
				To:			
Lea	d Agency:	FDOT		Length:	9.815		
				MTP Pg.:	5-3		
Phase	Fund Source	2023	2024	2025	2026	2027	Total
CST	ACNP	0	0	26,255,500	26,977,526	27,719,408	80,952,434
Total		0	0	26,255,500	26,977,526	27,719,408	80,952,434

Prior Year Cost:	
Future Year Cost:	124,950,849
Total Project Cost:	205,903,283
Project Description:	RESURFACING FOR P3 PROJECT/G/W 420809-3 CONCESSION AGREEMENT RESURFACING MAY NOT NECESSARILY OCCUR IN THE YEARS PROGRAMMEDIT WILL OCCUR WHEN NEEDED; FUNDING FOR AVAILABILITY PAYMENT

95
ć

4093542 I-95/I-595 EXPRESS LANES DIRECT CONNECT, I-95 FR STIRLING TO BROWARD BL

SIS



Work Summary:		INTERC LANES	HANGE - ADD	From:	From:					
				То:						
Lead Agency:		FDOT		Length: 8.485						
				MTP Pg.: 5	-4					
Phase	Fund Source	2023	2024	2025	2026	2027	Total			
DSB	FINC	100,000	100,000	0	0	0	200,000			
INC	FINC	500,000	4,500,000	0	0	0	5,000,000			
ENV	FINC	0	500,000	0	0	0	500,000			
Total		600,000	5,100,000	0	0	0	5,700,000			

Prior Year Cost:	498,955,196

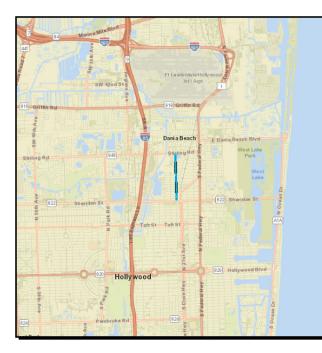
Future Year Cost: Total Project Cost:

504,655,196

Project Description:

I-95/I-595 XPRESS LNS DIR CONNECT G/W 432222-1 I-95 LIMITS FR S OF STIRLING RD TO S OF BROWARD BLVD.(3C) SB/WB +NB/WB RAMPS +5 LN WB CAUSEWAY;409354-1(PD&E);2014 MPO #19;409354-5 (REPAY);TRANS IMPROV FR S OF HOLLYWOOD BLVD TO STIRLING & FR DAVIE BLVD TO S OF BROWARD BLVD STATE FUND ONLY PER M. CLASGENS 10/02/19

4455261 NORTH 22ND/SW 12TH AVENUE FROM SHERIDAN STREET TO STIRLING ROAD Non-SIS



Work Summary:		BIKE LAN	E/SIDEWALK	From:				
				То:				
Lea	d Agency:	FDOT	FDOT Length: 1.027					
				MTP Pg.:	5-30			
Phase	Fund Source	2023	2024	2025	2026	2027	Total	
PE	SU	359,469	0	0	0	0	359,469	
ENV	TALU	10,000	0	0	0	0	10,000	
PE	TALU	5,000	0	0	0	0	5,000	
CST	SU	0	0	0	1,958,160	0	1,958,160	
CST	TALU	0	0	0	283,792	0	283,792	
Total		374,469	0	0	2,241,952	0	2,616,421	

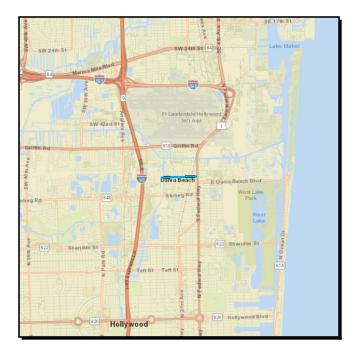
Prior Year Cost:

Future Year Cost: Total Project Cost:

2,616,421

Project Description: 2021 MPO CSLIP PRIORITY #14 FDOT DELIVERED

4439491 NW 1ST ST FROM BRYAN ROAD TO SR-5/US-1



Work Summary:		BIKE LAI	NE/SIDEWALK	From:	From:				
Lead Agency:				То:					
		CITY OF BEACH	DANIA	Length:	0.764				
		BERGH		MTP Pg.: 5-30					
Phase	Fund Source	2023	2024	2025	2026	2027	Total		
PE	SU	0	365,264	0	0	0	365,264		
CST	TALT	0	0	0	72,050	0	72,050		
CST	SU	0	0	0	2,646,937	0	2,646,937		
Total		0	365,264	0	2,718,987	0	3,084,251		

Prior Year Cost:

Future Year Cost:

Project Description:

Total Project Cost: 3,084,251

2021 MPO CSLIP PRIORITY #1 LAP WITH CITY OF DANIA BEACH PROVIDE WIDER SIDEWALKS, BIKE LANES, ON-STREET PARKING, TRAFFIC CALMING, ENHANCED CROSSWALKS AND LIGHTING AND PEDESTRIAN CROSSING OFTHE FEC RR ON NW 1ST FROM BRYAN BRYAN RD. TO SR-5/US-1

Non-SIS

4475441 SOUTHBOUND I-95 OFF RAMP TO WESTBOUND I-595

	838	W Sunrise Blvd				ق الاو
			W Sistrunk Blvd		AV AT WW	NE Std Ave
842 • AV 414 • SM 50		W Broward Blvd Melrose Park	V 3161 Ave	842	a42 syN 4th Ave	Fort Lauderdale
PetersRo	Broadview Park	736	B Davie Blvd		Davie Blyd	ava managara
	5	5W 24th St	Marina Mile Bled		SW 24th 5	
Pyan	441 L BROW MANNES	84	a John Ave			
Orange Dr.			SW 42nd St	A.	Ft Lauderdale/F Int'l An 818 Griffin Rd	follywood a
	- City	SW 40th Ave		SR	Dani a Beach	E Dania Beach Blvd
	St	irling:Rd	848		StirlingRd	Park

Wo	rk Summary:	LIGHTING		From:			
				То:			
Lead Agency:		FDOT		Length:	0.738		
				MTP Pg.:	5-36		
Phase	Fund Source	2023	2024	2025	2026	2027	Total
PE	SA	27,107	0	0	0	0	27,107
CST	ACSS	0	0	0	1,406,999	0	1,406,999
Total		27,107	0	0	1,406,999	0	1,434,106

SIS

Drier Veer Ceet	216 500
Prior Year Cost:	316,599
Future Year Cost:	
Total Project Cost:	1,750,705
Project Description:	B/C RATIO

B/C RATIO = 6.1 NPV 6,329,175 SHSP EMPHASIS AREA LANE DEPARTURE CRASHES MILL & RESURFACE (WITH HIGH FRICTION SURFACE) THE RAMP WITHIN LIMITS OF CURVE. INSTALL DYNAMIC CURVE WARNING SYSTEM ENHANCE LIGHTING WITHIN THE STUDY LIMITS (ADD NEW LIGHT POLES AND RE-LAMP EXISTING) (SEE WP45)

4438461 SR-818/GRIFFIN RD FROM SR-7/US-441 TO ANGLERS AVENUE



Work Summary:		LIGHTING		From:				
				То:				
Lead Agency:		FDOT		Length: 2.448				
				MTP Pg.: 5	-3			
Phase	Fund Source	2023	2024	2025	2026	2027	Total	
CST	ACSS	0	2,152,515	0	0	0	2,152,515	
CST	DIH	0	75,739	0	0	0	75,739	
Total		0	2,228,254	0	0	0	2,228,254	

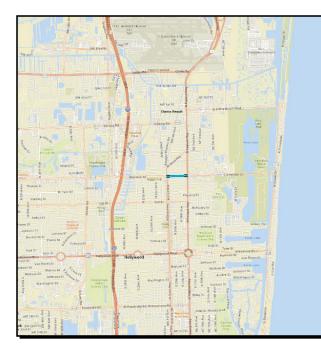
SIS

Prior Year Cost:	372,513
Future Year Cost:	
Total Project Cost:	2,600,767
Project Description:	ANTICIPA

ANTICIPATED NPV=\$2,300,395;B/C=3.4;REMOVE(1)EXISTING LUMINAIRE;INSTALL(1) NEW POLE WITH 338-WATT LED LUMINAIRES MOUNTED AT A HEIGHT OF 45 FEET; INSTALL (89) NEW LIGHT POLES (THAT AVOID UTILITY CONFLICTS)WITH 130-WATT LED LUMINAIRES MOUNTED AT A HEIGHT OF 35FEET;RETROFIT(65) EXISTING RETROFIT (65)EXISTING HPS COBRA HEAD WITH NEW LED 388-WATT LUMINAIRES

4479221 SR-822/SHERIDAN STREET FROM DIXIE HIGHWAY TO SR-5/US 1

Non-SIS



Work Summary:		PD&E/EMO STUDY		From:			
				То:			
Lead Agency:		FDOT		Length:	0.418		
				MTP Pg.:	5-36		
Phase	Fund Source	2023	2024	2025	2026	2027	Total
PDE	DDR	0	0	0	500,000	2,000,000	2,500,000
PDE	DIH	0	0	0	5,000	0	5,000
Total		0	0	0	505,000	2,000,000	2,505,000

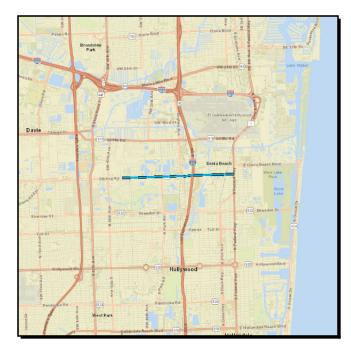
Prior Year Cost:

Future Year Cost:

Total Project Cost: Project Description: 2,505,000

2022 MPO ROADWAY PRIORITY # 9 IS R/W NEEDED

4463701 SR-848/STIRLING ROAD FROM WEST OF NORTH 58TH AVENUE TO SR-5/US-1 Non-SIS



Work Summary:		RESURFACING		From:			
				То:			
Lead Agency:		FDOT		Length: 3	8.94		
				MTP Pg.: 5	-36		
Phase	Fund Source	2023	2024	2025	2026	2027	Total
CST	DS	0	1,178,256	0	0	0	1,178,256
CST	DIH	0	29,488	30,325	0	0	59,813
CST	DDR	0	855,154	0	0	0	855,154
CST	ACNR	0	5,897,616	0	0	0	5,897,616
Total		0	7,960,514	30,325	0	0	7,990,839

Prior Year Cost:	1,067,265
Future Year Cost:	
Total Project Cost:	9,058,104
Project Description:	

SR-9/I-95 FR MIAMI-DADE/BROWARD COUNTY LINE TO PALM BEACH COUNTY LINE 4331088

Boca Raton Boca Ma SW 18t -Deerfield Beach Parkland Lighthouse Coral Springs Coconut Cr Margate Pompano Beach North Oakl and Park Wilton Manors Fort Lauderdale Plantation a Beach Hollywood Pembroke Pines Miramar " Hallandale tura Sunny Isles

Work Summary:			PRELIM ENG FOR FUTURE CAPACITY		From:			
				То:				
Lead Agency:		FDOT		Length:	25.307			
				MTP Pg.:	5-5			
Phase	Fund Source	2023	2024	2025	2026	2027	Total	
CST	DDR	500,000	250,000	0	0	0	750,000	
Total		500,000	250,000	0	0	0	750,000	

SIS

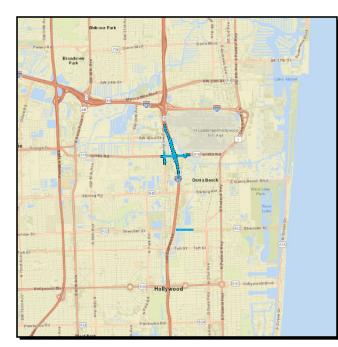
Prior Year Cost:	17,662,403
Future Year Cost:	
Total Project Cost:	18,412,403

Not a project. This funding is for a design consultant services to support the District Project Manager on the Design/Build for three (3) sections of the I-95 express lanes: 3A-1 (433108-4), 3A-2 (433108-5), and 3C (409354-2).

Project Description:

4391701 SR-9/I-95 FROM MIAMI-DADE/BROWARD COUNTY LINE TO NORTH OF GRIFFIN ROAD

SIS



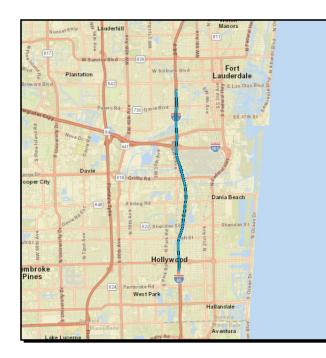
Work Summary:			INTERCHANGE JUSTIFICA/MODIFICA		From:			
				То:				
Lead Agency:		FDOT		Length:	13.183			
				MTP Pg.:	5-5			
Phase	Fund Source	2023	2024	2025	2026	2027	Total	
PDE	ACNP	6,000,000	0	0	0	0	6,000,000	
ENV	ACNP	0	0	20,000	0	0	20,000	
PE	ACNP	0	0	0	50,020,000	0	50,020,000	
Total		6,000,000	0	20,000	50,020,000	0	56,040,000	

Prior Year Cost:	620,672
Future Year Cost:	
Total Project Cost:	56,660,6
Project Description:	To have

6,660,672

To have a holistic analysis of the system effecting the interchanges of Griffin Road, Sheridan Street, and Sterling Road, these areas were included in the previously programmed PD&E study. Once the PD&E is completed, each interchange will be programmed with separate FM #â€[™]s to implement the identified improvements for design and construction phases as appropriate related to schedule and funding availability. (PD&E project is funded with SIS allocations.)

4093544 SR-9/I-95 FROM S OF SR-820/HOLLYWOOD BLVD TO DAVIE BLVD



Work Summary:		: LANDSC	LANDSCAPING		From:				
				То:					
Lead Agency:		FDOT		Length:	Length: 7.84				
				MTP Pg.:	5-3				
Phase	Fund Source	2023	2024	2025	2026	2027	Total		
PE	DIH	21,090	21,090	0	0	0	42,180		
PE	DDR	446,616	0	0	0	0	446,616		
CST	DIH	0	0	0	111,059	0	111,059		
CST	SA	0	0	0	2,776,463	0	2,776,463		
CST	DDR	0	0	0	374,823	0	374,823		
Total		467,706	21,090	0	3,262,345	0	3,751,141		

SIS

Prior Year Cost:

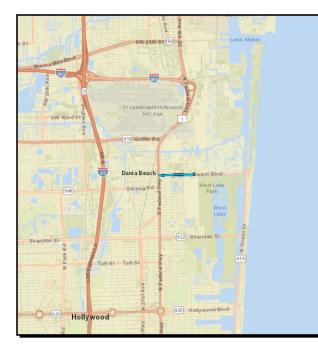
Future Year Cost: Total Project Cost:

Project Description:

3,751,141

STANDALONE LANDSCAPE ALONG SR-9/I-95 CORRIDOR AND HOLLYWOOD, SR-818/GRIFFIN RD, AND I-595 INTERCHANGES. I-95 EXPRESS PHASE 3C

4461981 SR-A1A/DANIA BEACH BLVD FROM SR-5/US-1 TO GULFSTREAM ROAD

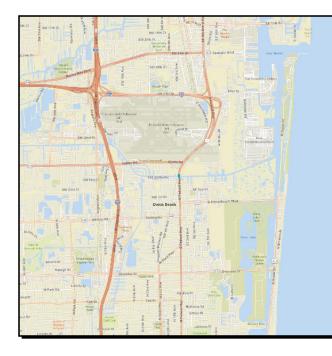


Work Summary:		RESURFACING		From:				
Lead Agency:				То:				
		FDOT		Length: 0.766				
				MTP Pg.: 5	-3			
Phase	Fund Source	2023	2024	2025	2026	2027	Total	
CST	DS	0	264,680	0	0	0	264,680	
CST	DIH	0	54,873	0	0	0	54,873	
CST	DDR	0	1,562,007	0	0	0	1,562,007	
Total		0	1,881,560	0	0	0	1,881,560	

Non-SIS

Prior Year Cost:	350,188
Future Year Cost:	
Total Project Cost:	2,231,748
Project Description:	

4492431 VARIOUS BRIDGES COUNTY-WIDE



Work Summary:				From:				
				То:				
Lead Agency:		FDOT		Length: 9.882				
				MTP Pg.:	5-36			
Phase	Fund Source	2023	2024	2025	2026	2027	Total	
PE	DIH	115,560	0	0	0	0	115,560	
PE	BRRP	834,600	0	0	0	0	834,600	
CST	DIH	0	0	0	107,760	0	107,760	
CST	BRRP	0	0	0	8,297,493	0	8,297,493	
Total		950,160	0	0	8,405,253	0	9,355,413	

Prior Year Cost:	10,000
Future Year Cost:	
Total Project Cost:	9,365,4
Project Description:	ADDRE

9,365,413

ADDRESSING INDEPENDENT SLAB MOVEMENT BETWEEN SONOVOID SLAB UNITS USING ULTRA HIGH PERFORMANCE CONCRETE JOINT REPAIR FOR THE FOLLOWING BRIDGES: 860001 (SR-5/US-1 OVER DANIA CANAL), 860002 (SR-5/US-1 OVER TARPON RIVER), 860094 (SR-842/BOWARD BLVD OVER HOLLOWAY CANAL), 860158 (SR-817/UNIVERSITY DR OVER NORTH NEW RIVER CANAL), 860340 (SR-816/OAKLAND PARK BLVD

Non-SIS

Section 3 - FLP: TRANSIT

4497291 SECURITY CAMERAS AT BROWARD TRI-RAIL STATIONS

Boca Raton Boca del Mar SW 18th S Deerfield Beach Parkland barg Rd worass Expy W 109 St Wiles Rd Lighthouse Point Coral Springs WSan ala D. Coconut Creek Margate Pompano Beach WAtlan North Tamarac W McNab R North Andrews Gardens Oakland Park Wilton Manors Lauderhill Fort Lauderdale Plantation Davi Dania Beach Hollywood Pembroke mbroke Rd Pines Miramar Hallandale

Work Summary: CAPITAL FOR FIXED From: ROUTE To: Lead Agency: SOUTH FL REG 0 TRANSPORT AUTH MTP Pg.: 5-30 Fund Phase Source 2023 2024 2025 2026 2027 Total 794,283 CAP FTAT 0 794,283 0 0 0 CAP SU 794,283 794,283 0 0 0 0 0 1,588,566 0 0 0 1,588,566 Total

Prior Year Cost:

Future Year Cost: Total Project Cost:

Project Description:

1,588,566

2022 MPO CSLIP PRIORITY #27 CSLIP Cycle 5 FLEX TO SFRTA

Section 5 - FLP: RAIL

4170313 SOUTH FLORIDA EAST COAST CORRIDOR (SFECC) CORRIDOR MANAGEMENT

Boca Raton Boca del Mar SW 18th Deerfield Beach Parkland Wiles Re Coral Springs Lighthouse Point W.S. Coconut Cree Margate Pompano Beach North W McNab R Jakland Park V-ton Manors Lauderhill Fort Plantation Hillywood Pembroke Pines fallandale Miramar Miran entura Sunny Isles Mi

Work Summary:			RAIL CAPACITY PROJECT		From:				
				То:					
Lead Agency:		FDOT		C)				
			MTP Pg.: 5-3						
Phase	Fund Source	2023	2024	2025	2026	2027	Total		
PDE	DPTO	2,000,000	0	0	0	0	2,000,000		
Total		2,000,000	0	0	0	0	2,000,000		

Prior Year Cost:	8,441,134
Future Year Cost:	
Total Project Cost:	10,441,134
Project Description:	PHASE 1 AND PHASE 2 STUDIES UNDER 417031-1; D31 IS UNDER SEGMENT 8

-Section 8 - TRANSPORTATION PLANNING

4417331 A1A MULTIMODAL STUDY



800,000

Work Summary:		URBAN CORRIDOR PLANNING		From:				
Lead Agency:				То:				
		FDOT	FDOT		Length: 30.253			
				MTP Pg.: 5	-3			
Phase	Fund Source	2023	2024	2025	2026	2027	Total	
PLN	DDR	800,000	0	0	0	0	800,000	
Total		800,000	0	0	0	0	800,000	

Prior Year Cost:

Future Year Cost:

Total Project Cost: Project Description:

SR-858/HALLANDALE BEACH BLVD TO SR-810/HILLSBORO BLVD INCLUDES RESILIENCY COMPONENT-2021 BROWARD MPO ROADWAY PRIORITY #13; SR-A1A FROM HALLANDALE BEACH BLVD TO SOUTH OF ARIZONA STREET IS R/W NEEDED

Non-SIS