# TRANSPORTATION IMPROVEMENT PROGRAM FY 2021-2025

Municipal Reports

**Parkland** 

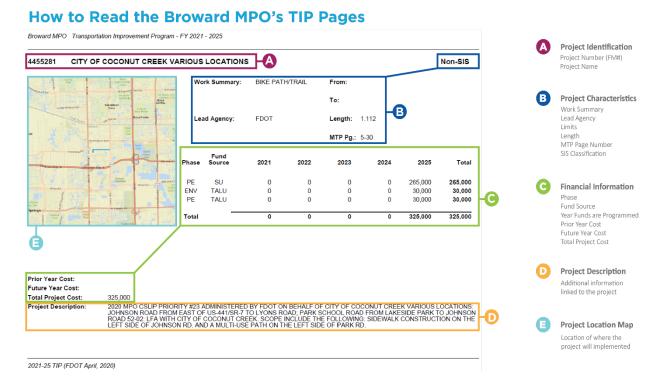


# **Transportation Improvement Program Overview**

The Broward Metropolitan Planning Organization (MPO)'s Transportation Improvement Program (TIP) is a five-year program that prioritizes and documents the funding of transportation improvement projects the region expects to build over the next five years. The projects include reconstruction, maintenance, and operation of major highways, arterials, and intersections; maintenance and expansion of the public transit, aviation, and port systems; construction for bicycle paths, and improvements for pedestrians within the Broward region.

The Broward MPO updates the TIP annually and the MPO Board approves the TIP in July every year. The most recently approved TIP by the Board is the FY 2021-2025 TIP. The full TIP document is available at the link <a href="https://browardmpo.org/core-products/transportation-improvement-program-tip">https://browardmpo.org/core-products/transportation-improvement-program-tip</a>.

To help municipal partners review and monitor projects in the TIP falling in their jurisdiction, the Broward MPO has extracted a list of projects for each municipality from the FY 2021-2025 TIP. The list presented includes projects that fall in this municipal boundary but exclude county-wide and state-wide projects. The chart to the right illustrates how project information is organized.



The TIP may be revised due to changes in project status, project cost, and/or available revenues. These changes can be either a TIP amendment or an administrative modification. To download most recent Municipal TIP Report, please visit <a href="http://broward.dtstiptool.com/">http://broward.dtstiptool.com/</a>



# **Steps to download the most recent Municipal TIP Report:**

- Step 1: Visit <a href="http://broward.dtstiptool.com/">http://broward.dtstiptool.com/</a>
- Step 2: Click the tab titled "Search TIP"
- Step 3: Scroll down to the bottom of the page to the section titled "Geographic"
- Step 4: Under "Layer Name" click the dropdown icon and select "Cities"
- Step 5: A new dropdown option titled "Field Value" will appear. Click the dropdown icon and select the municipality of your choice.
- Step 6: Once the desired municipality is selected, **click** the "Search" button at the bottom of the screen.
- Step 7: A results tab will appear with a list of projects that are located within the selected municipal boundary. **Click** the "Generate Report" tab to the right.
- Step 8: Unselect "Cover Page"
- Step 9: At the bottom of the page you are presented options on how you would like the information displayed. **Read** through the options and **select** the one of your choice.
- Step 10: Click the "Run Report" button.
- Step 11: A new button will appear below, titled "Download Report". **Click** this and you will be directed to a new tab with a downloadable PDF of your customized report.
- Step 12: Enjoy!

For questions please contact Christopher Restrepo at <a href="mailto:restrepoc@browardmpo.org">restrepoc@browardmpo.org</a> or (954) 876-0061.



# Section 1 - HIGHWAYS

### 4399951 HOLMBERG RD FROM HERON BAY BLVD TO PINE ISLAND RD

**Non-SIS** 



**Work Summary:** BIKE LANE/SIDEWALK From:

To:

Lead Agency: **FDOT** Length: .514

MTP Pg.: 5-3

| Phase | Fund<br>Source | 2021   | 2022    | 2023 | 2024 | 2025 | Total   |
|-------|----------------|--------|---------|------|------|------|---------|
| ENV   | TALT           | 40,000 | 0       | 0    | 0    | 0    | 40,000  |
| CST   | TALT           | 0      | 39,354  | 0    | 0    | 0    | 39,354  |
| CST   | LF             | 0      | 82,284  | 0    | 0    | 0    | 82,284  |
| CST   | SU             | 0      | 495,514 | 0    | 0    | 0    | 495,514 |
| CST   | TALU           | 0      | 94,887  | 0    | 0    | 0    | 94,887  |
| Total | _              | 40,000 | 712,039 | 0    | 0    | 0    | 752,039 |

265,000 **Prior Year Cost:** 

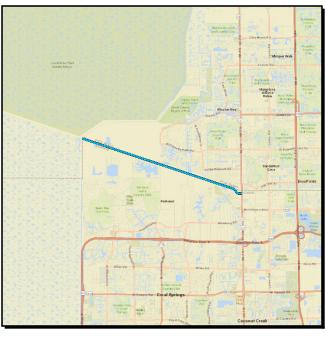
**Future Year Cost:** 

**Total Project Cost:** 1,017,039

2016 MPO CSLIP PRIORITY #10 FDOT IS DOING THE PROJECT ON BEHALF OF CITY OF PARKLAND RESTRIPING AND WIDENING FOR BICYCLE LANES AND THE ADDITION OF A RIGHT-TURN LANE. **Project Description:** 

### 4365641 LOXAHATCHEE RD. FROM ARTHUR MARSHALL LOXAHATCHEE REFUGE TO SR-7/US-441

**Non-SIS** 



**Work Summary:** ROAD RECONSTRUCTION - 2 From:

To:

Lead Agency: **FDOT Length:** 6.150

MTP Pg.: 5-3

| Phase | Fund<br>Source | 2021 | 2022 | 2023       | 2024 | 2025 | Total      |
|-------|----------------|------|------|------------|------|------|------------|
| CST   | LF             | 0    | 0    | 4,827,876  | 0    | 0    | 4,827,876  |
| CST   | SU             | 0    | 0    | 12,653,092 | 0    | 0    | 12,653,092 |
| CST   | SA             | 0    | 0    | 5,598,231  | 0    | 0    | 5,598,231  |
| Total |                | 0    | 0    | 23,079,199 | 0    | 0    | 23,079,199 |

**Prior Year Cost:** 2,177,005

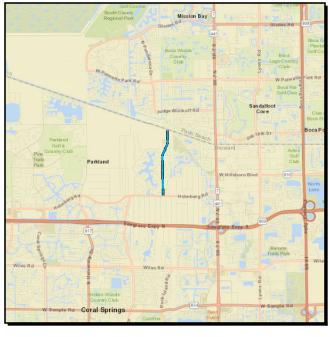
**Future Year Cost:** 

**Total Project Cost:** 25,256,204

2015 MPO PRIORITY #6 MPO BIKE/PED PROGRAM PROJECT 5202=LF WITH THE CITY OF PARKLAND 5203=LF WITH BROWARD COUNTY REALIGNING EXIST 2 LANE ROAD FOR ADDITION OF BIKE LANE **Project Description:** 

## 4415801 PARKSIDE DRIVE FROM HOLMBERG ROAD TO LOXAHATCHEE ROAD

**Non-SIS** 



Work Summary: BIKE LANE/SIDEWALK From:

To:

Lead Agency: FDOT Length: 1.544

**MTP Pg.:** 5-3

| Phase | Fund<br>Source | 2021    | 2022   | 2023 | 2024 | 2025      | Total     |
|-------|----------------|---------|--------|------|------|-----------|-----------|
| PE    | SU             | 909,832 | 0      | 0    | 0    | 0         | 909,832   |
| ENV   | SU             | 0       | 10,000 | 0    | 0    | 0         | 10,000    |
| CST   | SU             | 0       | 0      | 0    | 0    | 2,134,529 | 2,134,529 |
| CST   | SA             | 0       | 0      | 0    | 0    | 1,002,085 | 1,002,085 |
| Total |                | 909,832 | 10,000 | 0    | 0    | 3,136,614 | 4,056,446 |

**Prior Year Cost:** 

**Future Year Cost:** 

**Total Project Cost:** 4,056,446

**Project Description:** 2020 MPO CSLIP PRIORITY #1 FDOT IS DOING THE PROJECT ON BEHALF OF CITY OF PARKLAND

# Section 2 - TURNPIKE

# 4354611 WIDEN SAWGRASS (SR869) ATLANTIC BLVD TO SR7 (MP 8.6-18.4) (6TO10 LNS)

SIS

Total State State

Work Summary: ADD LANES & From: RECONSTRUCT

To:

Lead Agency: FDOT Length: 10.582

**MTP Pg.:** 5-6

| Total       | 2025 | 2024 | 2023 | 2022        | 2021      | Fund<br>Source | Phase      |
|-------------|------|------|------|-------------|-----------|----------------|------------|
| 70,500      | 0    | 0    | 0    | 0           | 70,500    | PKYI           | ROW        |
| 1,000,000   | 0    | 0    | 0    | 0           | 1,000,000 | PKYI           | PE         |
| 204,375,348 | 0    | 0    | 0    | 204,375,348 | 0         | PKBD           | CST        |
| 500,000     | 0    | 0    | 0    | 500,000     | 0         | PKBD           | RRU        |
| 100,000     | 0    | 0    | 0    | 100,000     | 0         | PKYI           | ENV        |
| 206,045,848 | 0    | 0    | 0    | 204,975,348 | 1,070,500 | •              | -<br>Total |

**Prior Year Cost:** 18,925,728

**Future Year Cost:** 

**Total Project Cost:** 224,971,576

**Project Description:** 

Section 9 - Maintenance

# 4367295 HIGHWAY LIGHTING - SAWGRASS XWAY (SR 869)

**Non-SIS** 



Work Summary: LIGHTING From:

To:

Lead Agency: FDOT Length: .000

**MTP Pg.:** 5-3

| Phase | Fund<br>Source | 2021    | 2022    | 2023    | 2024    | 2025    | Total   |
|-------|----------------|---------|---------|---------|---------|---------|---------|
| MNT   | PKM1           | 100,000 | 100,000 | 100,000 | 100,000 | 100,000 | 500,000 |
| Total | -              | 100,000 | 100,000 | 100,000 | 100,000 | 100,000 | 500,000 |

Prior Year Cost: 748,058

**Future Year Cost:** 

**Total Project Cost:** 1,248,058

**Project Description:**