

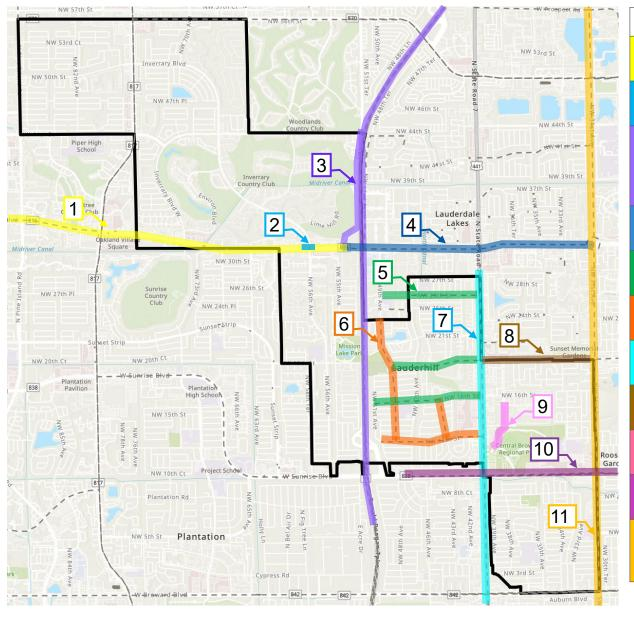




Additional Information / time permitting

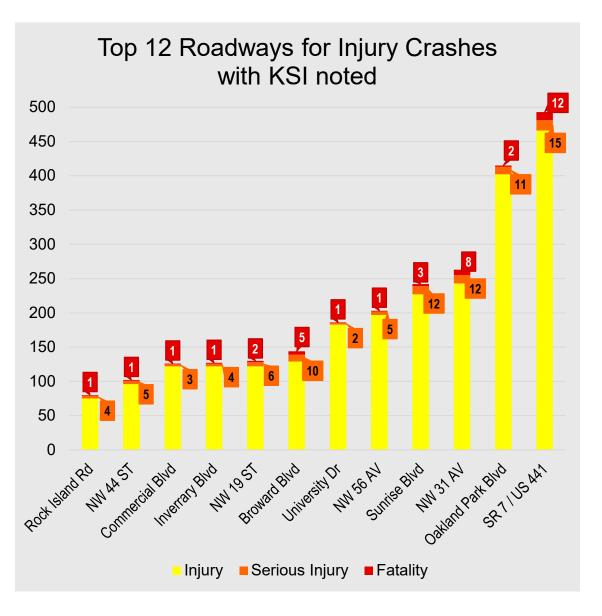


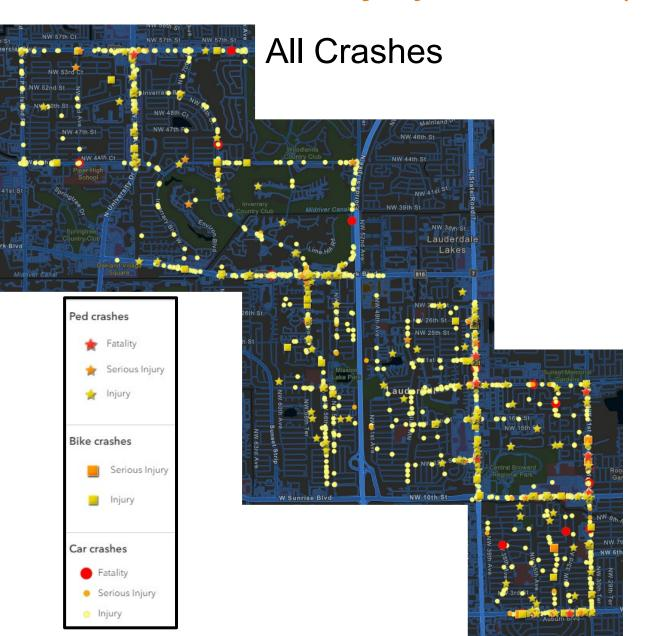
Lauderhill TMP: Planned Improvements / Studies

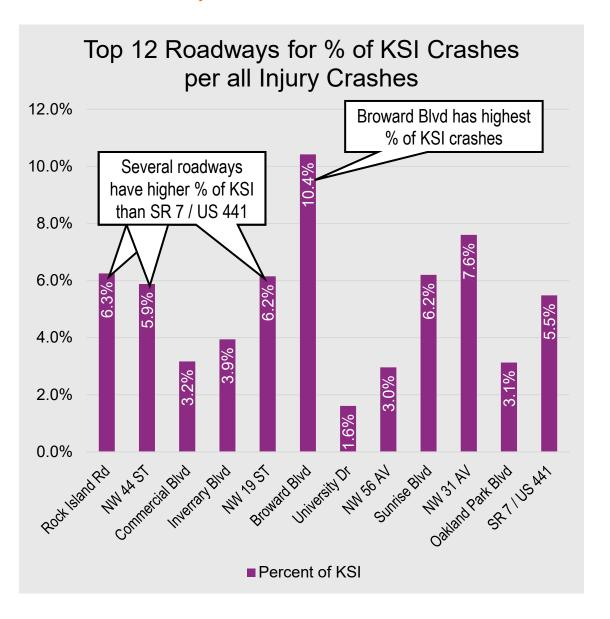


	Roadway	Ownership	Improvement / Study	Status
1	OP Blvd	County & FDOT	PREEMO (BRT)	Planning
2	OP Blvd & NW 56 Av	FDOT	Signalization improvements	Design – FY 2025 Const – FY 2028
3	Rock Island Rd & Turnpike	County & FDOT	Rock Island Rd realignment; new Turnpike exchange at Oakland Park Blvd; Turnpike Widening	Design – FY 2029
4	Oakland Park Blvd (Rock Island Rd eastward)	FDOT	RRR	Construction – FY 2026
5	NW 16 St, NW 19 St, & NW 26 St	County & City	Bike / Ped Improvements (with SR7 Improvements)	Construction - 2024
6	NW 49 Av, NW 12 St, NW 43 Te	City	Bike / Ped Improvements (CSLIP Project)	Design – FY 2028
7	SR 7 /US 441	FDOT	RRR; Broward Safety Action Plan (Study)	Construction – 2026 Study Underway
8	NW 19 St (441 to NW 31 Av)	County	Broward Safety Action Plan (Study)	Study underway
9	NW 38 Av	City	Access to Central Regional Park (Broward MAP / Surtax)	Design – FY 2027
10	Sunrise Blvd (NW 49 Av eastward)	FDOT	RRR	Construction - 2027
11	NW 31 Av	County	Bike / Ped Improvements; Broward Safety Action Plan (Study)	Design – 2025 Study Underway

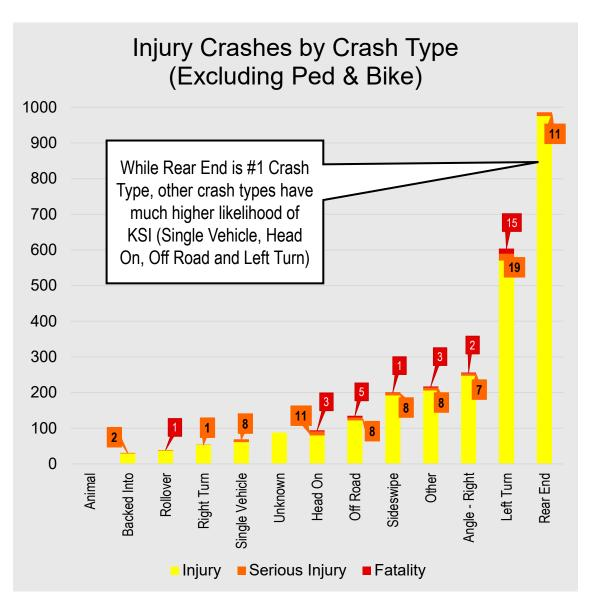


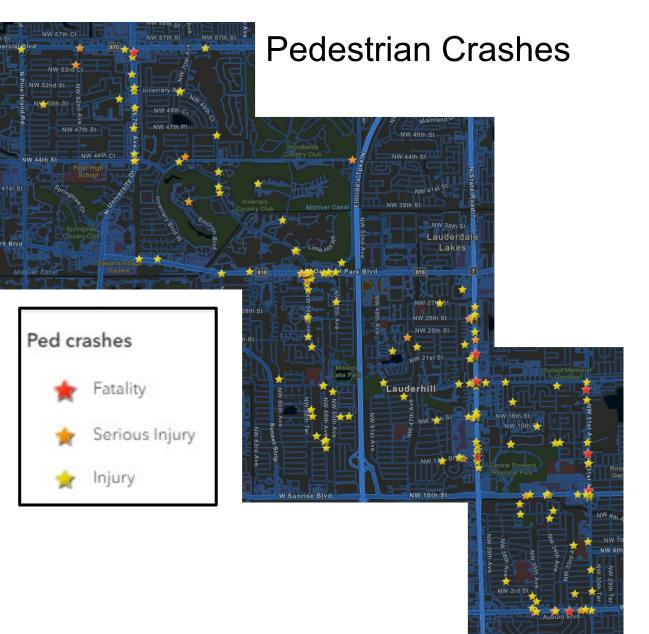


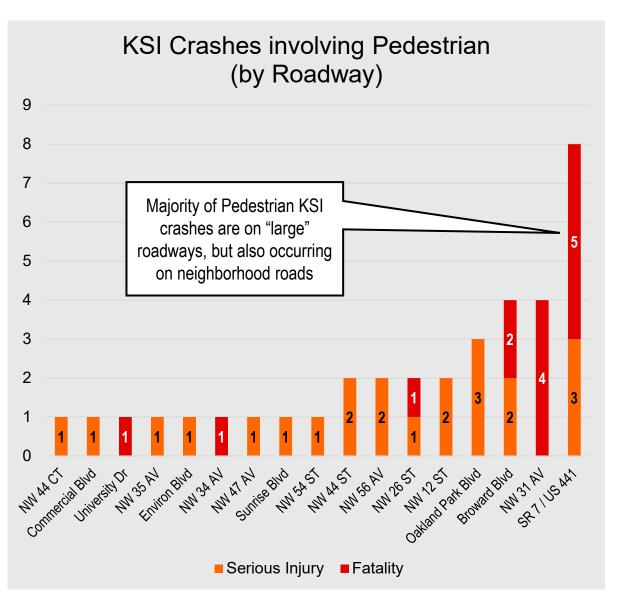


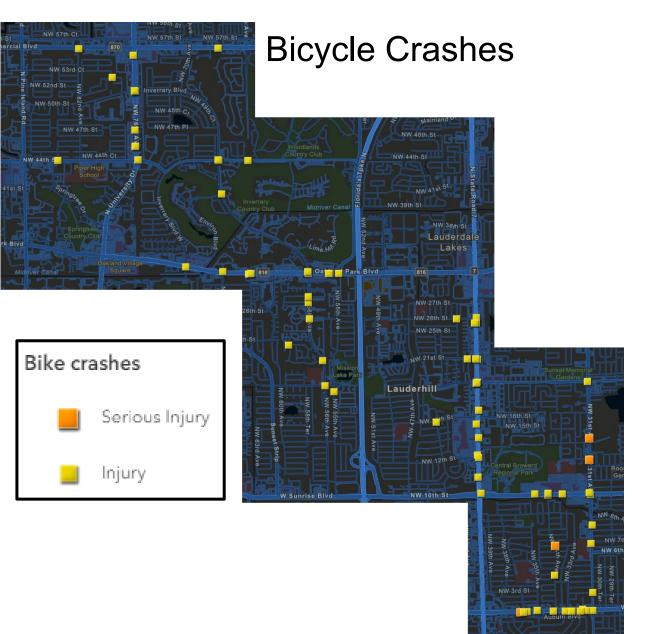


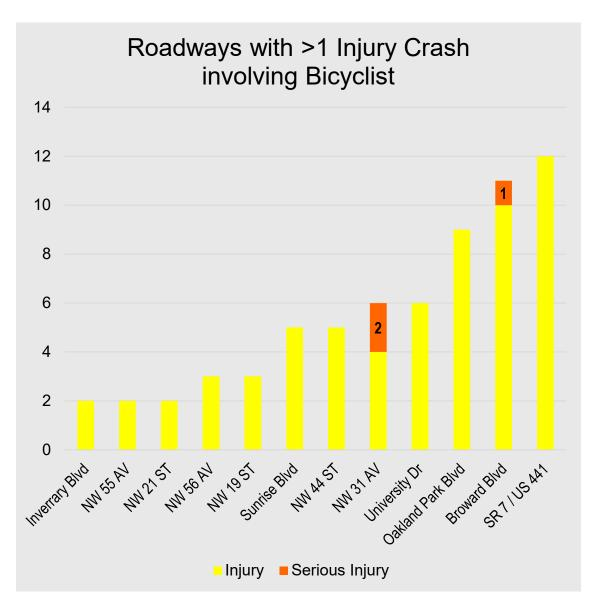




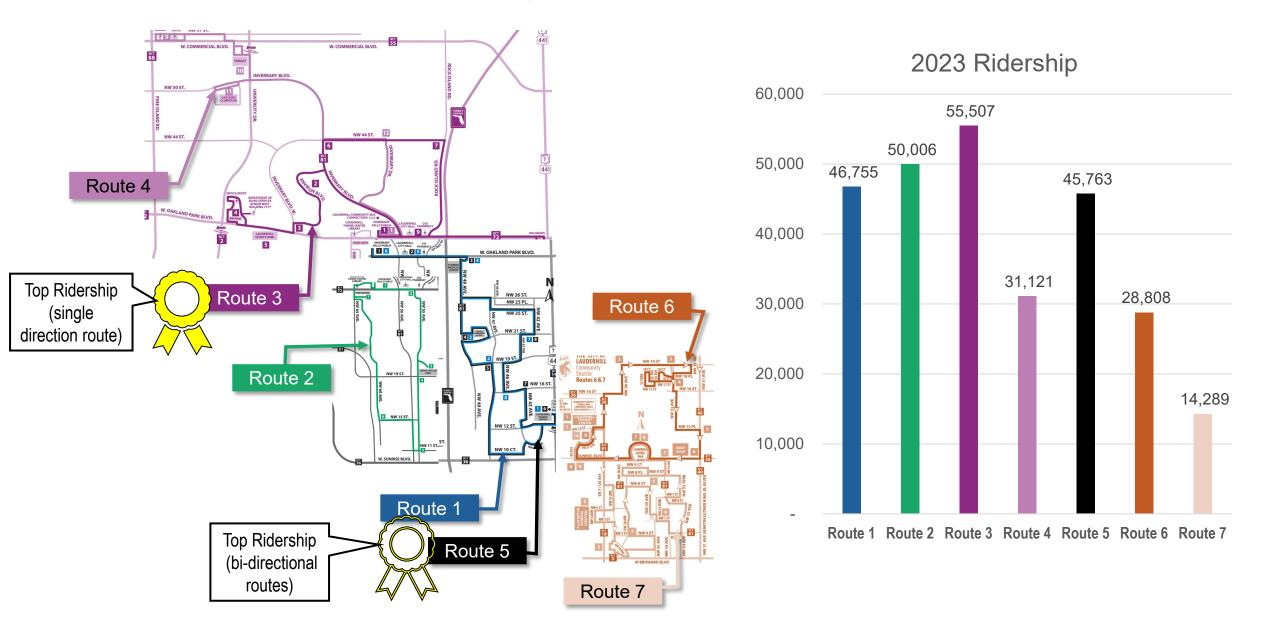








Lauderhill TMP: Community Shuttle Ridership



Lauderhill TMP: BMPO Equity Indicators

These concentration "scores" are derived from data obtained from the U.S. Census American Community Survey 2022 5-Year Estimates. These scores illustrate the concentration of the selected indicators within a census block group relative to the county as a whole.

