





Agenda

1. Lauderhill TMP: Basic Information

- Agency Introductions
- TMP Purpose
- TMP Schedule
 - (Re) Validation of City Transportation Plan
 - Current Status

2. About Lauderhill

- Youthful City
- City of Elders
- Other Notable Information
- Lauderhill TMP Vision
- Roadway Jurisdiction

3. Discussion

- Planned Improvements and Studies
- (Re) Validation

4. Next Steps








Introductions

MPO Staff:

- Karen Friedman, Senior Planner (TMP Project Manager)
 - FriedmanK@Browardmpo.org
- Andrew Riddle, Community Planning Manager
 - RiddleA@browardmpo.org







Andrew Riddle Community Planning Manager





Technical Assistance for TMP: Purpose

Identify *multimodal* projects based on planning principles:

- ✓ Reflect best practices
 ✓ Demonstrated community support
- ✓ Productive collaboration with facility owners ✓ Well-defined scopes of work
- ✓ Defensible cost estimates ✓ Align with federal / state / local priorities
- ✓ Improve safety, mobility, and accessibility for *all roadway users*, *especially* vulnerable users

TMP *multimodal* project categories:

- Pedestrian facilities / amenities
 Bicycle facilities / amenities
- Transit facilities / amenities Safety improvements Traffic calming
- facilities Landscaping and resilience facilities

The TMP is *not* intended to:

- Manage roadway congestion
- Assess projects of a scale or complexity that would require a feasibility study

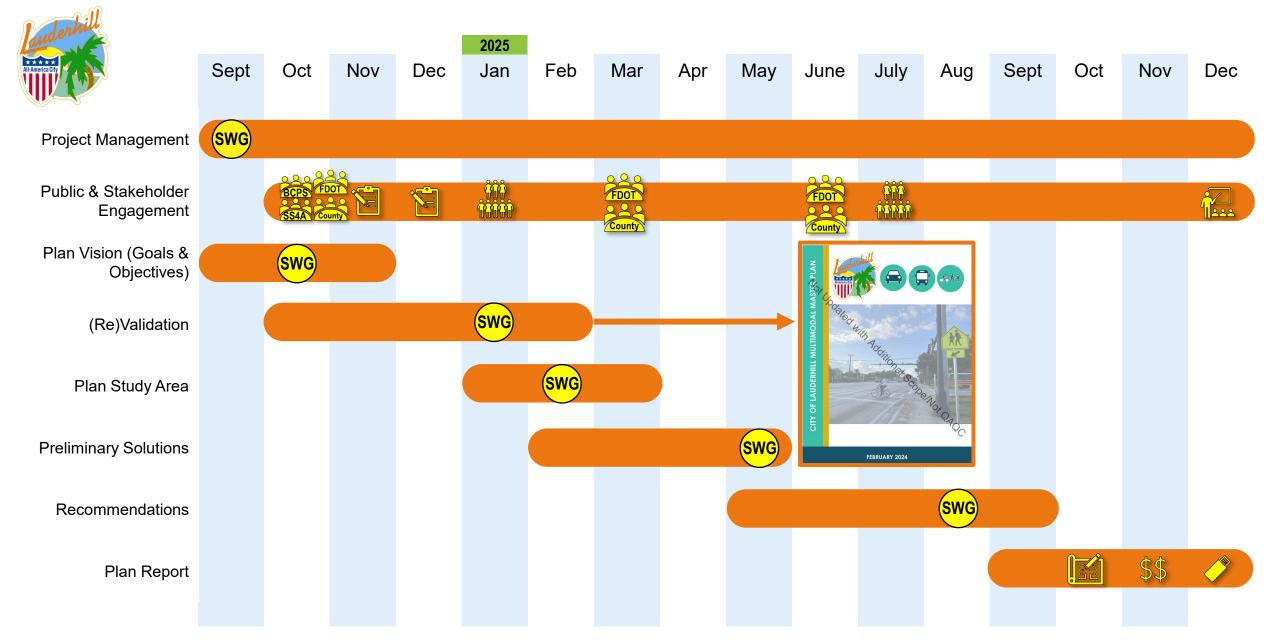








Lauderhill TMP: Schedule



(Re) Validation / General Reflections



NW Plan:

- Completed June 2021
- Study Area: Commercial Blvd to Oakland Pk Blvd; Rock Island Rd to Pine Island Rd
- 8 Study Roadways
- 11 Study Intersections



Citywide Plan:

- · Completed Feb. 2024
- Study Area: Commercial Blvd to Oakland Pk Blvd; Rock Island Rd to Pine Island Rd
- 14 Study Roadways
- 9 Study Intersections
- 4 Network
 Enhancements

Overview of Recommendations

- Recommendations to address vehicular delay
 - Extending left and right turn lanes
 - Signal timing optimization
 - Addition of new turn lanes, including double left turn lanes
 - Addition of acceleration lanes
 - Eliminating no right turn on red
- Recommendations to address pedestrian travel
 - Sidewalk gap closure
 - New multi-use paths
- Recommendations to address pedestrian crossings
 - Addition of pedestrian countdown signals
 - ADA improvements (adding detectable warnings)
 - Upgrade of crosswalks to high visibility
- · Recommendations to address bike travel
 - Addition of standard bike lanes (in one location)
 - New multi-use paths
- · Recommendations to address transit
 - Bus route extension
 - Installation of shelters or benches
 - Removal of one transit stop

Summary of Recommendations

- Recommendations are not considered in relation to each other. For example, how does the addition of a double left turn lane or right turn permissive phase impact people walking?
- Recommendations do not seem to address crash history, especially as related to walking and biking crashes.
- Generally the recommendations are vehicle focused.
- Additional bus stop recommendations likely to be carried forward but may change based on further study.
- Limited discussion of pedestrian crossing enhancements other than high emphasis crosswalks.
- Limited discussion of bike facilities at intersections.
- No discussion of bike level of stress; bike recommendations likely not all ages and abilities.
- No discussion of crossing needs outside of currently signalized intersections.
- No discussion of intersections outside of study network. Should be considered for segments at a minimum.
- Limited discussion of bike facilities in southeastern half of city.

Lauderhill TMP: Schedule - Current Status



- Oct. 10 SurveyMonkey live
- ➢ Oct. 24 City SWG Meeting #2 (TMP Vision)
- Oct. 24 Safe Streets For All NW 31st Ave. Icon Map meeting
- Oct. 24 Safe Streets For All NW 19th St. Icon Map meeting
- Oct. 29 Broward Schools Facility Planning Director meeting
- Oct. 31 Broward County Staff (including BCT) meeting
- Oct. 31 FDOT Staff (including Turnpike) meeting



About Lauderhill.....













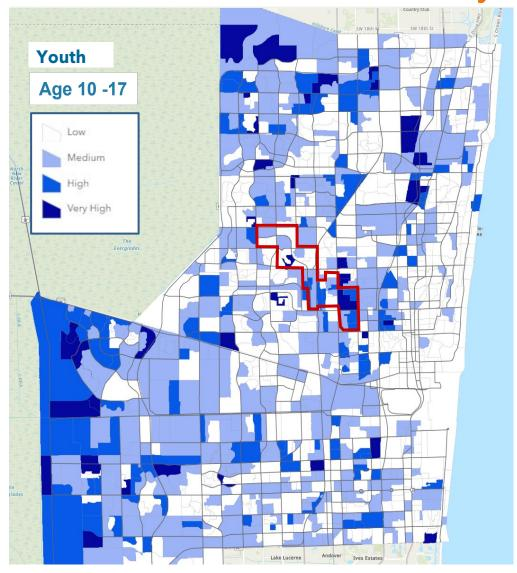




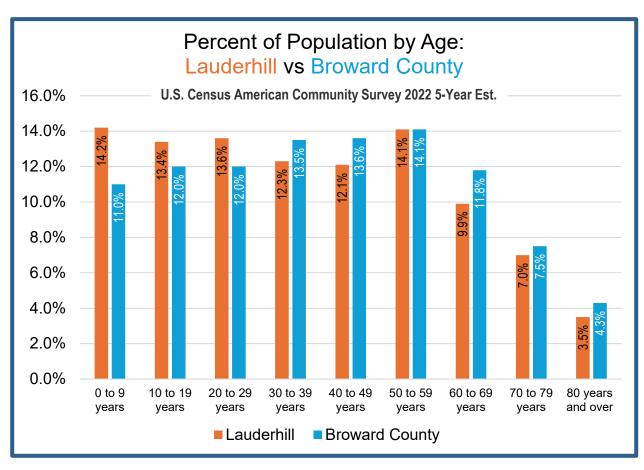




Lauderhill TMP: Youthful City



These concentration "scores" are derived from data obtained from the U.S. Census American Community Survey 2022 5-Year Estimates. These scores illustrate the concentration of the selected indicators within a census block group relative to the county as a whole.



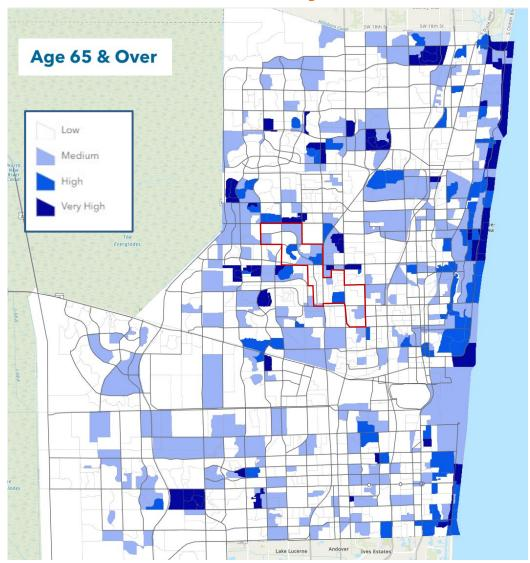
Median Age in Lauderhill compared to Broward County



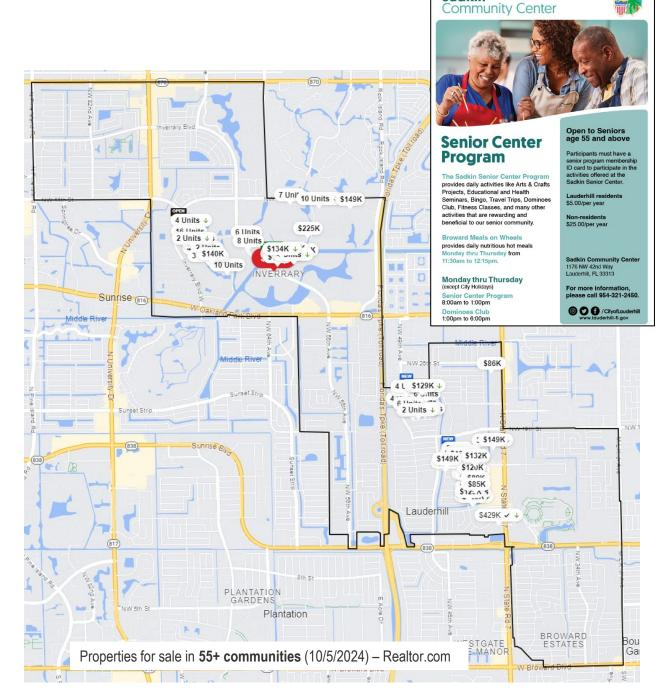
*% Diff. shows the percentage increase or decrease as compared to the original geography.

Sources: US Census ACS 5-year

Lauderhill TMP: City for Elders

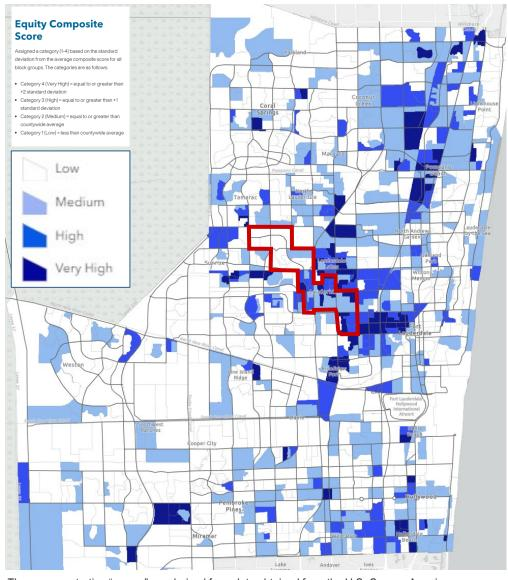


These concentration "scores" are derived from data obtained from the U.S. Census American Community Survey 2022 5-Year Estimates. These scores illustrate the concentration of the selected indicators within a census block group relative to the county as a whole.



Sadkin

Lauderhill TMP: Other Notable Numbers



These concentration "scores" are derived from data obtained from the U.S. Census American. Community Survey 2022 5-Year Estimates. These scores illustrate the concentration of the selected indicators within a census block group relative to the county as a whole.

- 7 Community Shuttle Routes
- 2 Hassidic synagogues at Inverrary Dr & NW 44 St
- 9 Broward Public Schools:

	In City	Boundary Zones
Elementary	7	12
Middle	2	5
High	1	4

77.04%

80%

73.84%

2 Libraries

Public Transit

Drive Carpool

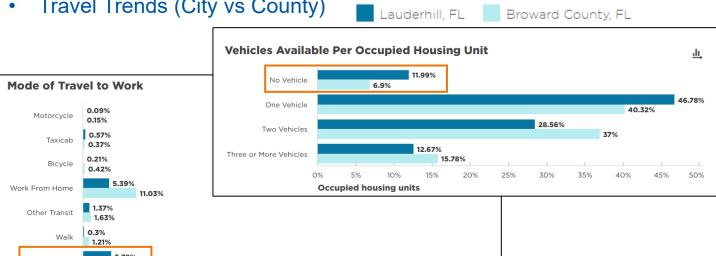
Drive Alone

- 26 Parks & Community Centers
- Travel Trends (City vs County)

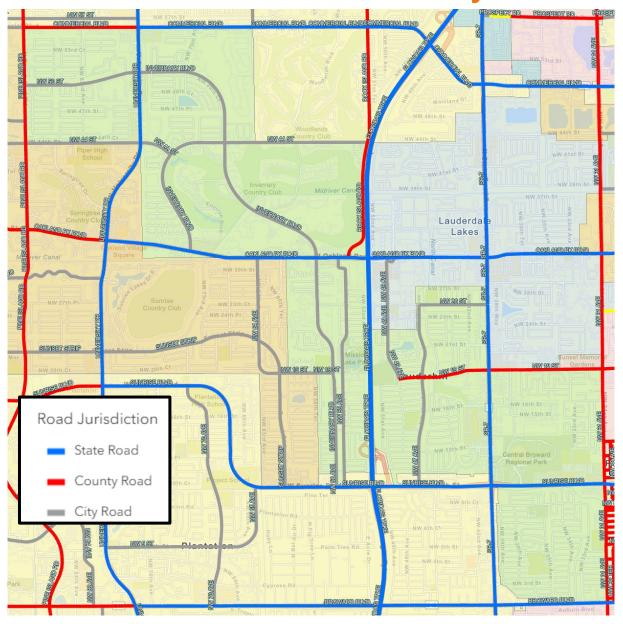
9.24%

9.27%

People per working capita 16 and Over



Lauderhill TMP: Roadway Jurisdiction



RESOLUTION NO. 93-117

A RESOLUTION APPROVING THE TRAFFIC ENGINEERING AGREEMENT BETWEEN BROWARD COUNTY AND THE CITY OF LAUDERHILL WHEREBY BROWARD COUNTY AGREES TO PERFORM TRAFFIC ENGINEERING FUNCTIONS FOR THE CITY OF LAUDERHILL.

BE IT RESOLVED BY THE COMMISSION OF THE CITY OF LAUDERHILL, FLORIDA:

<u>Section 1.</u> The Traffic Engineering Agreement between Broward County and the City of Lauderhill, a copy of which is attached hereto, is approved and ratified.

<u>Section 2</u>. The Mayor and all appropriate City officials are authorized to execute this Agreement and any other documents which may be required to fulfill the terms of this Resolution.

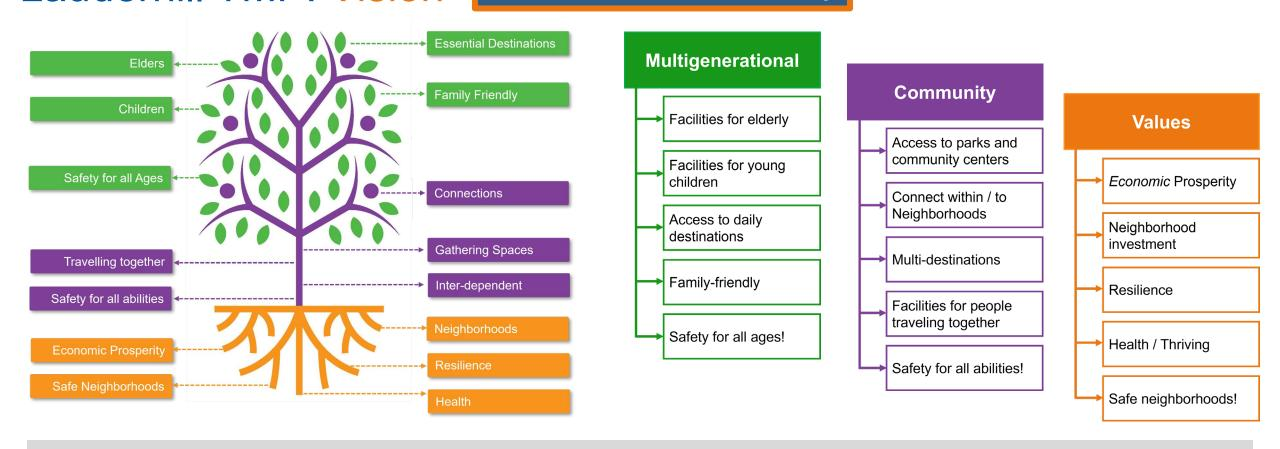
Section 3. The amendments to Article 4 and Article 14 as set forth in the letter from John P. Clement to Richard R. Smith dated September 1, 1993 shall be made part of the Agreement.

Section 4.	This resolu	ution shall take e	effect immediatel	y upon its passage.
DATED this 13th	day of	September	, 1993.	
PASSED AND AD	OPTED on	first reading this	13th day of _	September
1993			/	11 1

Sleve Liebernas

Lauderhill TMP: Vision

rooted in the values of family



The Vision of the Lauderhill Transportation Master Plan is to ensure the City's transportation system is rooted in the values of family. The TMP is intended to identify improvements that create safe and family-friendly multimodal transportation facilities. The TMP recognizes that the City's transportation facilities have a different but equally important role to play in helping people safely, conveniently, and comfortably get around.


Discussion















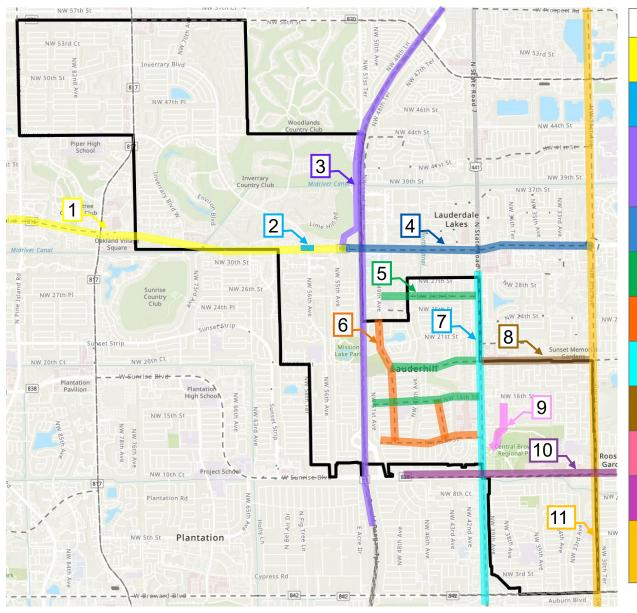




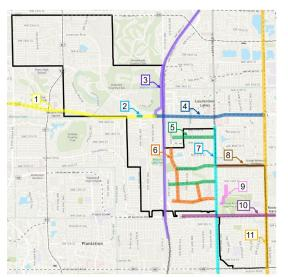








	Roadway	Ownership	Improvement / Study	Status
1	OP Blvd	County & FDOT	PREEMO (BRT)	Planning ?
2	OP Blvd & NW 56 Av	FDOT	Signalization improvements	Design – FY 2025 Const – FY 2028
3	Rock Island Rd & Turnpike	County & FDOT	Rock Island Rd realignment; new Turnpike exchange at Oakland Park Blvd; Turnpike Widening	Design – FY 2029 ?
4	Oakland Park Blvd (Rock Island Rd eastward)	FDOT	RRR	Construction – FY 2026
5	NW 16 St, NW 19 St, & NW 26 St	County & City	Bike / Ped Improvements (with SR7 Improvements)	Construction - 2024
6	NW 49 Av, NW 12 St, NW 43 Te	City	Bike / Ped Improvements (CSLIP Project)	Design – FY 2028
7	SR 7 /US 441	FDOT	RRR; Broward Safety Action Plan (Study)	Construction – 2026 Study Underway
8	NW 19 St (441 to NW 31 Av)	County	Broward Safety Action Plan (Study)	Study underway ?
9	NW 38 Av	City	Access to Central Regional Park (Broward MAP / Surtax)	Design – FY 2027 ?
10	Sunrise Blvd (NW 49 Av eastward)	FDOT	RRR	Construction - 2027
11	NW 31 Av	County	Bike / Ped Improvements; Broward Safety Action Plan (Study)	Design – 2025 Study Underway



FOOT

Financial Project ID: 4295691-22-01 • Florida Department of Transportation District Foundation

	•			
	Roadway	Ownership	Improvement / Study	Status
1	OP Blvd	County & FDOT	PREEMO (BRT)	Planning

PROJECT OVERVIEW:

Project Overview: Connects activity centers between A1A and Sawgrass Mills Mall. Includes:

- 15 miles of Bus Rapid Transit (BRT) along Oakland Park Boulevard
- · Approximately 16 branded stations
- · Exclusive transit lanes where feasible
- · Supplemental fixed route local service

Anticipated Annual Ridership: 2.4M - 3.2M

Projected Opening: EOY 2028

Estimated Investment: \$226M



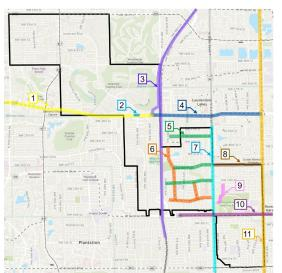
- What is the current status?
- Where is the BRT station location?
- Is the area near Lauderhill going to be BAT lanes or center-running?





Figure 7-2: BAT Lane with Bus Alternative on Oakland Park Boulevard





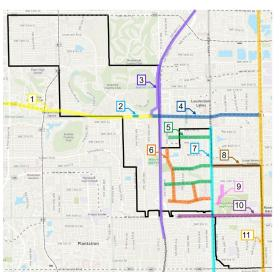
- What is the current status?
- What multimodal facilities are included for Rock Island Rd?

	Roadway	Ownership	Improvement / Study	Status
3	Rock Island Rd & Turnpike	County & FDOT	Rock Island Rd realignment; new Turnpike exchange at Oakland Park Blvd; Turnpike Widening	Design – FY 2029




PHOTO RENDERING OF PROPOSED INTERCHANGE LOOKING NORTH

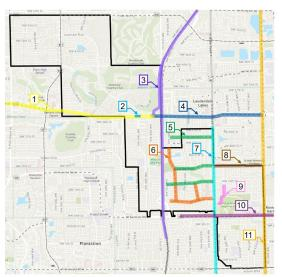




 Has the County identified funding for design or construction for NW 19 St?







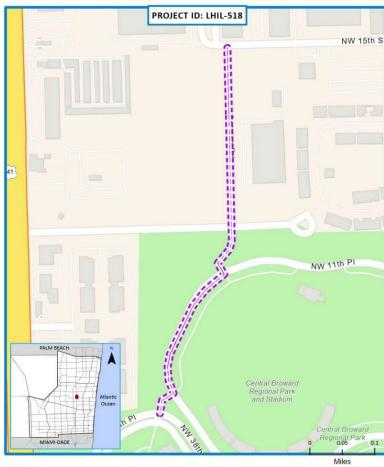
	Roadway	Ownership	Improvement / Study	Status
9	NW 38 Av	City	Access to Central Regional Park (Broward MAP / Surtax)	Design – FY 2027

- What is the current status?
- Who is the PM for this project?
- Can we get copies of this plan?



Interested in the Independent Transportation Surtax Oversight Board?

Visit: https://mapbroward.broward.org



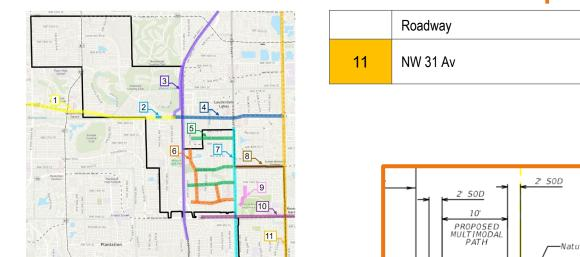
Every reasonable effort has been made to assure the accuracy of this map. Broward County does not assume any liability arising from use of this map. THIS MAP IS

BCGIS. Public Works Department, Transportation Department, Broward MPO, and Municipal R&M Surtax Application Portal

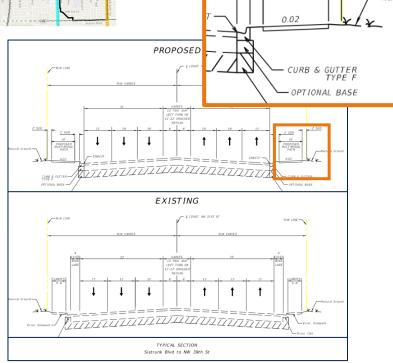
particular purpose

PROVIDED WITHOUT WARRANTY OF ANY KIND, either expressed or implied, including, but not limited to, the implied warranties of merchantability and fitness for a

Municipal projects that are labeled as "citywide" for Planning or Design phases will be updated with specific location information if the project(s) move into Construction



- What is the County's schedule for design?
- Will there be public meetings?





Status

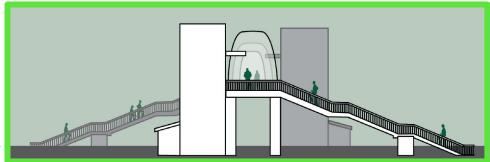
Improvement / Study

Ownership

NW Plan: Network Recommendations Concepts

Middle River Trail Extension (From Citywide Plan – Network Enhancements)





Plan Recommendation: Construct Shared Use Path and pedestrian bridge over turnpike and Inverrary Drive; add crossing enhancements

Comments: Agree with recommendations; may enhance based on existing conditions analysis if appropriate

Citywide Plan: Network Recommendations Concepts

NW 19th Street Extension



NW 38th Avenue Pedestrian Bridge



Plan Recommendation: Add pedestrian bridge

over Sunrise Blvd

Comments: Unclear if / how people biking will

be accommodated

Lauderhill TMP: Next Steps



MPO Next Steps

- Attend Stakeholder meetings: Safe Streets for All, Broward Schools, Broward County, & FDOT
- Finalize initial Public Engagement Plan (including scheduling January 2025 Community Meetings)
- 3. Refine Goals and Objectives + Develop TMP Evaluation Framework:
 - Complete (Re) Validation of McMahon Plan Recommendations
 - Prepare Citywide, high level existing conditions assessment
- 4. Data Collection + Field Visits (Ongoing)
- 5. Analyze Results of TMP Survey (Survey closes Dec 15th)

Next Steps with Broward County

- Provide feedback on City's NW & Citywide Transportation Plan
- January 2025 Invited to TMP Community Meetings
- March 2025 Meeting to present Plan Study Area Roadways + Existing Conditions

