

Broward Complete Streets Advisory Committee (CSAC) Meeting

Monday, July 10, 2017



HOUSEKEEPING

- Please make sure you have signed in and have an agenda.
- This meeting is being recorded.
- Please introduce yourself and the organization(s) you represent.







INTERACTIVE MEETING POLLING

- Looking for your feedback during the meeting today
- Event code: G318

E CSAC March 2017 Meeti	Questions Polls					
SAC March 2017 leeting 9 - 13.03.2017	Live poll					
Live	Intro Question I like to sing 80s pop music in the car (or when I walk, ride, or take transit).					
My profile	Strongly Disagree					
	O Disagree					
	O Agree					
	Strongly Agree					
	Send					





MPO CURRENT EFFORTS

- Groundbreaking Events
- Let's Go Walking! 2017 Planning
- Complete Streets Master Plan PAC Kick-Off
- CSAC Commuter Challenge







GROUNDBREAKING EVENTS

- Hollywood Boulevard June 27
- Over 90 people in attendance!







LET'S GO WALKING! 2017 - PLANNING







COMPLETE STREETS MASTER PLAN - PAC

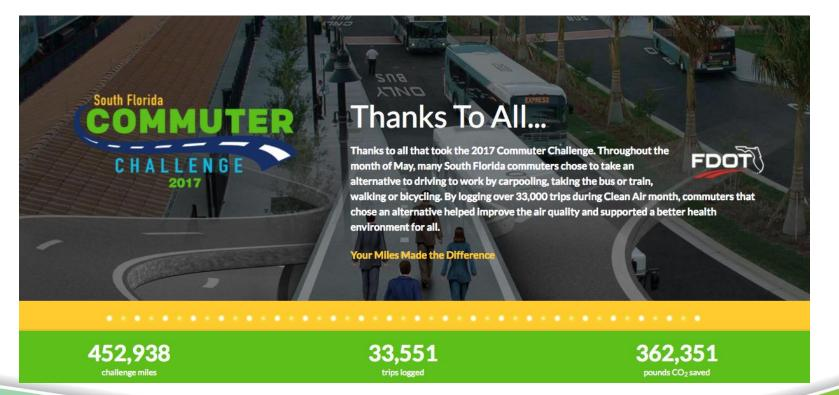
- Next phase of mobility projects is being developed focused on the comfort and safety of non-motorized users
- Public outreach will occur in Fall 2017
- Lane elimination project coordination process is being developed
- Top 3 Priorities as selected by PAC
 - Safety
 - Social Equity
 - Added Mobility Options





CSAC COMMUTER CHALLENGE

• Schedule for September 2017 to November 2017









FDOT Complete Streets Handbook

Presented by: Alexander Barr Complete Streets Coordinator





Florida Department of **TRANSPORTATION**

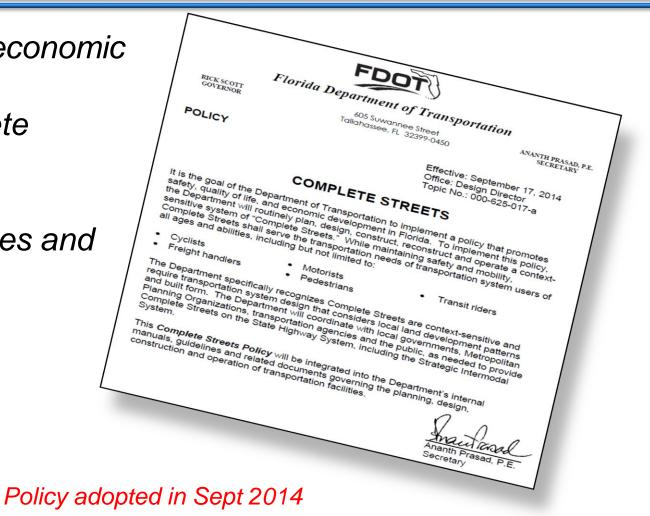
Complete Streets Handbook and FDOT Design Manual Update

July 2017



FDOT Complete Streets Policy

- Promotes safety, quality of life, and economic development.
- Context sensitive system of "Complete Streets."
- Serve the transportation needs of transportation system users of all ages and abilities, including:
 - Cyclists
 - Freight Handlers
 - Motorists
 - Pedestrians
 - Transit riders





Schedule

Key Milestones


- Apr 25, 2017 First Draft of 2018 FDOT Design Manual (FDM) External Draft of Complete Streets Handbook
- May 26, 2017 Comments due on Draft Complete Streets Handbook
- Jun 2017 Final Draft of Complete Streets Handbook
- Jul 2017 Second Draft of 2018 FDM (external)
- Aug 2017 Training on FDM Context Based Design
- Sept 28, 2017 Workshop at D4 with Locals
- Nov 2017 Posting of 2018 FDM
- Jan 2018 FDM becomes effective





Complete Streets Handbook

- Introduces FDOT Context Classifications
- Adds Context Classification to Project Scoping
- Discusses Role of Local Government
- Discusses Role of FDOT
- Not a Design Manual!
- Not a "Best Practices" book!





- What to expect from **FDOT**
- What is expected from Local Partners
- Guidance on Context Classification
- Relies on FDM for criteria

4/25/17 EXTERNAL DRAFT

Contents

- FDOT COMPLETE STREETS POLICY
- ADOPTED SEPTEMBER 17, 2014
- í٧

Executive Summary

- CONTEXT-BASED PLANNING AND DESIGN WHAT IS FDOT'S APPROACH TO COMPLETE 1
- COMPLETE STREETS PRINCIPLES AND THE FLORIDA TRANSPORTATION PLAN
- WHAT IS IN THIS HANDBOOK?
- NEXT STEPS 6

Partnership and Agency 7

- THE ROLE OF COMMUNITY VISIONS
- HOW LAND USE SUPPORTS COMPLETE
- PROJECT DEVELOPMENT PROCESS
- 8
- 9
- 10

Context-Based **Complete Streets**

- TRANSPORTATION CHARACTERISTICS
- ENVIRONMENTAL CHARACTERISTICS CONTEXT CLASSIFICATION RELATIONSHIP 27
- 31
- WITH EXISTING HANDBOOKS AND 31 PROCESSES

Implementing Complete 34 Process for

REGIONAL TRANSPORTATION PLANNING

- AND COMPLETE STREETS PROJECT PLANNING AND COMPLETE 34
- DEFINING CONTEXT CLASSIFICATION IN 35
- THE FDOT PROCESS 39
- IMPLEMENTATION FUNDING AND MAINTENANCE 47
- 47

48

Design Considerations for Complete Streets

- CONTEXT-BASED DESIGN CONTROLS THE ROADWAY AS PART OF A SYSTEM
- UNIQUE DESIGN CONSIDERATIONS 48
- 56 60

Appendix

- Land Use Tools to Support Safe and Comfortable APPENDIX A
- A1 Multimodal Travel
- Context Classifications Case Studies APPENDIX B A7
- How to Calculate Floor Area Ratio if Not Defined in A16 APPENDIX C Zoning Code
- Proposed FDM Design Speed Ranges by Context A17 APPENDIX D Classifications For Non-Limited-Access Facilities
- Draft Sample Context Classification Letter of A18 APPENDIX E Agreement with Local Governments
- List of Handbooks and Guidance Documents that A20 APPENDIX F Include Tools for Implementing Complete Streets

FDOT Complete Streets Handbook

- Collaboration


- FDOT'S ROLE THE ROLES OF PARTNERS

- 13
- CONTEXT CLASSIFICATION
- 14



No New Funding

- Complete Streets is a philosophy, not a funding program
- Projects will be programmed and funded as they are today but.....will now include context classification
- Increased emphasis on partnerships and assembling funding packages





Context Classification System

- At the heart of Complete Streets
- Puts the context in "context-based design"
- Based on the common "transect"
- Allows fine-tuned designs beyond "urban/rural"

 Determines design criteria, including appropriate design speed





Handbook Review

		Land Use	Building Height	Building Placement	Fronting Uses	Location of Off-street Parking	Roadway Connectivity		
							Intersection Density	Block Perimeters	Block Length
Context Classification	Distinguishing Characteristics	Description	Floor Levels	Description	Yes/No	Description	Intersections/ Square Mile	Feet	Feet
C1-Natural	Lands preserved in a natural or wilderness condition, including lands unsuitable for settlement due to natural conditions.	Conservation Land, Open Space, or Park	N/A	N/A	N/A	N/A	N/A	N/A	N/A
C2-Rural	Sparsely settled lands; may include agricultural land, grassland, woodland, and wetlands.	Agricultural or Single-Family Residential	1 to 2	Detached buildings with no consistent pattern of setbacks	No	N/A	N/A	N/A	N/A
C2T-Rural Town	Small concentrations of developed areas immediately surrounded by rural and natural areas; includes many historic towns.	Retail. Office, Single-Family or Multi-Family Residential, Institutional, or Industrial	1 to 2	Both detached and attached buildings with no, shallow (<10'), or medium (10' to 24') front setbacks	Yes	Mostly on side or rear; occasionally in front	>100	<3,000	<500
C3R-Suburban Residential	Mostly residential uses within large blocks and a disconnected or sparse roadway network.	Single-Family or Multi-Family Residential	1 to 2, with some 3	Detached buildings with medium to large (>10') front setbacks	No	Mostly in front: occasionally in rear or side	<100	N/A	N/A
C3C-Suburban Commercial	Mostly non-residential uses with large building footprints and large parking lots within large blocks and a disconnected or sparse roadway network.	Retail, Office, Multi- Family Residential, Institutional, or Industrial		Detached buildings with medium to large (>10') setbacks on all sides	No	Mostly in front; occasionally in rear, or side	<100	>3,000	>660
C4-Urban General	Mix of uses set within small blocks with a well-connected roadway network. May extend long distances. The roadway network usually connects to residential neighborhoods immediately along the corridor or behind the uses fronting the roadway.	Single-Family or Multi-Family Residential, Institutional, Neighborhood Scale Retail, or Office	taller buildings	Both detached and attached buildings with no, shallow (<10'), or medium (10' to 24') front setbacks	Yes	Mostly on side or rear; occasionally in front	>100	<3,000	<500
C5-Urban Center	Mix of uses set within small blocks with a well-connected roadway network. Typically concentrated around a few blocks and identified as part of a civic or economic center of a community, town, or city.	Retail, Office, Single-Family or Multi-Family Residential, Institutional, or Light Industrial	1 to 5, with some taller buildings	Both detached and attached buildings with no, shallow (<10'), or medium (10' to 24') front setbacks	Yes	Mostly on side or rear; occasionally in front, or in shared off-site parking facilities	>100	<2,500	<500
C6-Urban Core	Areas with the highest densities and building heights, and within FDOT classified Large Urbanized Areas (population >1,000,000). Many are regional centers and destinations. Buildings have mixed uses, are built up to the roadway, and are within a well-connected roadway network.	Retail, Office, Institutional, or Multi-Family Residential	>4, with some shorter buildings	Mostly attached buildings with no or shallow (<10') front setbacks	Yes	Side or rear; often in shared off-site garage parking	>100	<2,500	<660



Who Will Determine Context Classification?

District Staff

- District can assign staff to oversee context classification evaluation
- Multiple offices/groups should be involved
- On projects where FDOT currently coordinates with local governments, FDOT should continue to coordinate with local governments to calibrate context classification
- Local form-based codes and zoning can be used to inform FDOT's context classification determination
- Final determination is made by FDOT



www.FLcompletestreets.com

Highlights:

- FDM is a replacement for the Plans Preparation Manual (PPM)
- Design criteria are in the FDM, not in the Complete Streets Handbook
- Introduces context classification to determine design criteria
- First draft is ready for review at <u>www.FLcompletestreets.com</u>



Context Classification	Allowable Design Speed Range for Non-SIS (mph)	Minimum Design Speed for SIS (mph)
CI – Natural	55-70	65
C2 – Rural	55-70	65
C2T – Rural Town	25-45	40
C3 – Suburban	35-55	50
C4 – Urban General	30-45	45
C5 – Urban Center	25-35	35
C6 – Urban Core	25-30	30





Regional Workshops for Local Partners

- » September 19 Tallahassee
- » September 21 Tampa
- » September 26 Orlando
- » September 28 Ft Lauderdale

Context Classification, Handbook Structure, District Coordination

Look for updates at <u>www.FLcompletestreets.com</u>



- FDOT Complete Streets Handbook
- FDOT Design Manual
- ITE/CNU Recommended Practice: Designing Walkable Urban Thoroughfares
- The SmartCode
- www.FLcompletestreets.com







www.FLcompletestreets.com



Mobility Management Facilitation Program

Presented by: Corine Farguson Mobility Management Facilitator



Constorck center Discovering Abilities-Building Independence Mobility Management Facilitation Program

ABOUT ANN STORCK CENTER



- Mission: Dedicated to enriching the lives of children and adults with developmental disabilities
- 1950s Ann Storck opened the Pediatric Care Center
- 1981 Pediatric Care Center became Ann Storck Center, Inc.
- PROGRAMS: Residential Services, Transportation Services, Adult Day Training, Early Intervention Preschool, Expressive Arts and Hi-Ability Therapy Program
- Serving 300 individuals daily on 25,000 sq. feet of living and learning space





OVERVIEW OF ACTIVITY

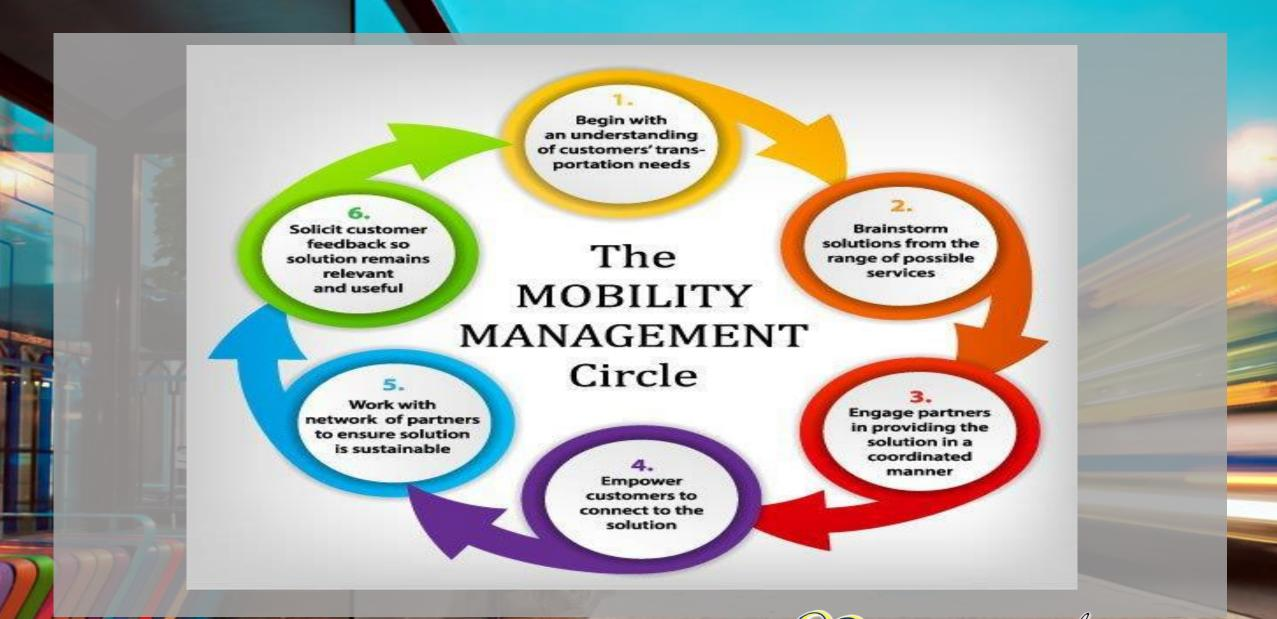
- Pilot project in its infancy
- Establish team
- Meet with partners & key stakehold
- SituationalWork-plan





av





Dannstorckcenter Discovering Abilities-Building Independence

SITUATIONAL APPRAISAL

MPOs

CTCs



Ann Storck Center, Inc.

DRAFT SITUATIONAL APPRAISAL QUESTIONNAIRE



Palm Beach County Situational Appraisal

Mobility Management Facilitation Program Mobility Management Facilitators will work with regional stakeholders to address mobility for individuals with disabilities and the aging population, by increasing their access to healthcare, employment, education, and other life-sustaining activities.



Ann Storck Center, Inc.

FDO

DRAFT SITUATIONAL APPRAISAL QUESTIONNAIRE



Cannstorckcenter™ Discovering Abilities-Building Independence



SurveyMonkey

METHODOLOGY

Stakeholders:

- Service providers
- Coordinated Contractors
- **Potential Coordinated Contractors**
- Human Services Agencies
- **Transportation Vendors**
- Individuals
 - **Advocacy Groups**







W-I-I-F-M?

KNOWLEDC





QUESTIONS?



Telephone: 888-825-TRIP (8747) Transit Email Address: Mobilitymanagement@annstorckcenter.org **TRANSIT WEBPAGE:** www.annstorckcenter.org/Mobility-Management-Program (Under Construction)





Mobility Hubs: A Complete Streets Approach

July 10, 2017

James Cromar Deputy Executive Director, Strategic Initiatives

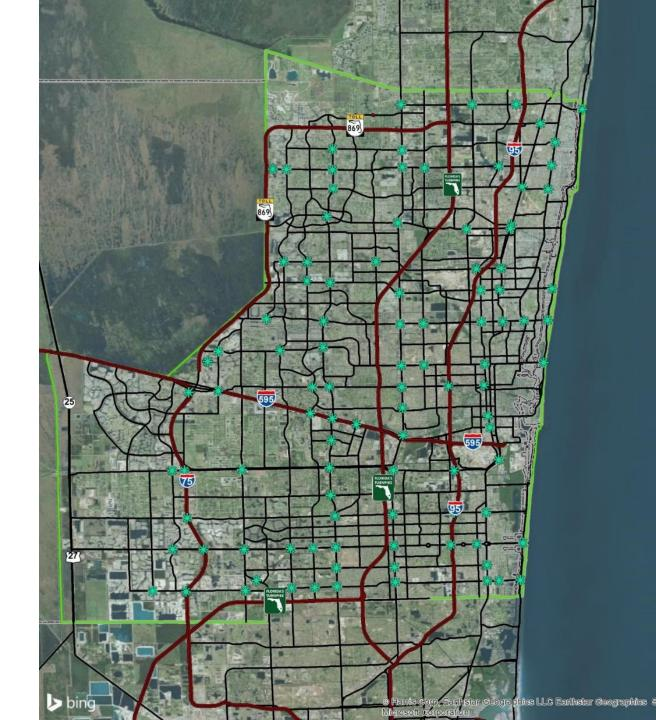


Where did we begin?

"Mobility Hubs are locations where **people meet transit** and are classified by the *expected* transit use and surrounding land use."

2035 Transportation Transformation





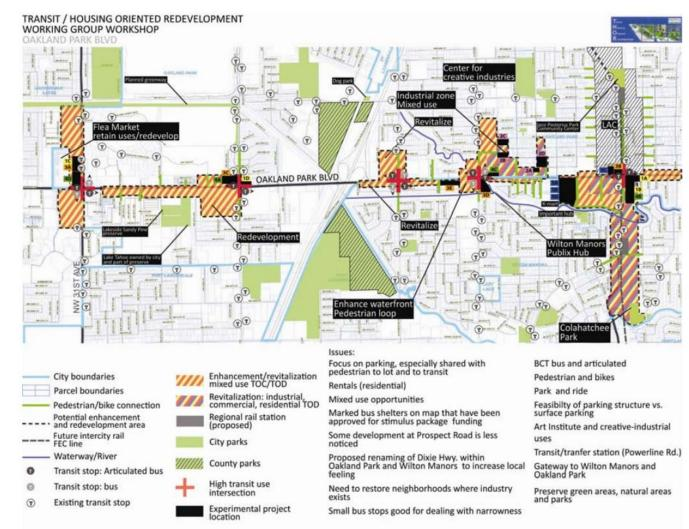




Fig 19. Strategic Area Plan developed at the Project Management Team charrette. Source: Broward Community Design Collaborative, Kevin Cruz and Anthony Abbate. (Spring 2009)

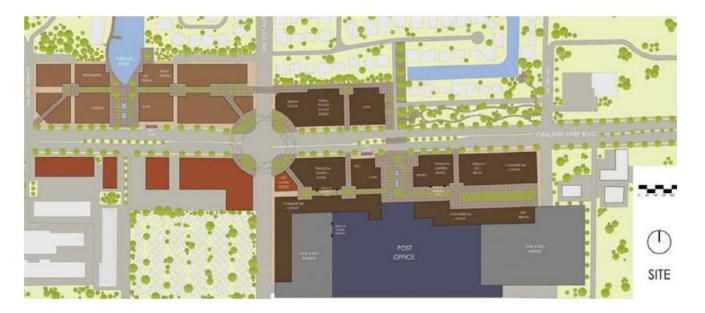


Fig 16. Preferred area plans. Plan detail of the highest rated scheme (Oakland Park Boulevard and NW 31 Avenue) from the first community scorecard event. Note the predominant pedestriar circulation (indicated in taupe) is off of the main corridor; pedestrian access to transit facilities is enhanced through the use of water features and shade trees; pedestrian and bicycle access is provided to nearby waterways. A circular form with corresponding crosswalk design creates a coherent urban space at the intersection with NW 21 Avenue. Source: FAU School of Architecture, Gregory Hoffman, Francisco Martinez-Agullo. (Spring 2009)





Fig 17a. Preferred area plans. Plan of 2nd ranked scheme (Oakland Park Boulevard at Andrews Avenue) from the first community scorecard event. The scheme features redevelopment of existing industrial uses and commercial shopping centers with mixed uses; predominant pedestrian circulation off of the main corridor; and enhancement of the accessand use of existing waterways and landscapes. Source: FAU School of Architecture, Brian Collins, Alan Dritenbas. (Spring 2009)





Fig 17b. Plan detail of 2nd ranked scheme (Oakland Park Boulevard at Andrews Avenue) illustrating bus pull out and pedestrian crossing configurations. Crosswalks are aligned with pedestrian passageways and entrances while continuous overhangs provide shelter at redevelopment sites fronting each transit facility. Source: FAU School of Architecture, Brian Collins, Alan Dritenbas. (Spring 2009)



Gateway Hubs \$8.2M



Anchor Hubs \$1.9M

Community Hubs \$57K





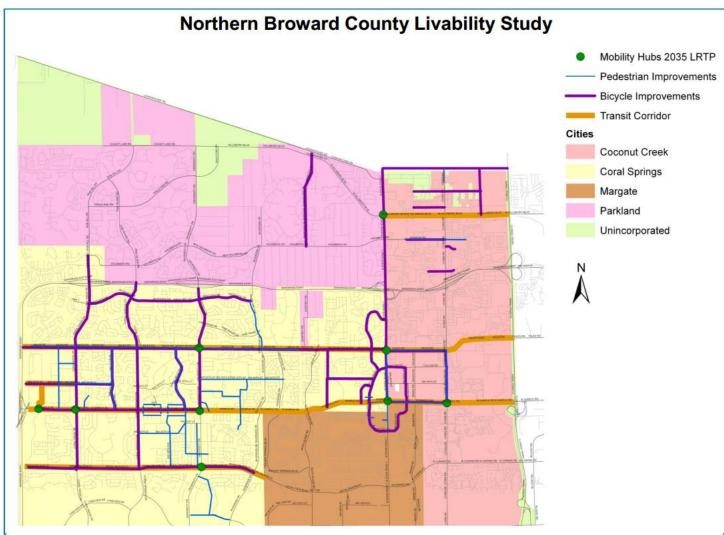
Mobility Hubs



High Capacity



Northern Broward County Livability Study





Recommendations for bicycle and pedestrian facilities seek to improve connectivity around transit corridors and Mobility Hubs. Source: Broward MPO

Northern Broward County Livability Study





ba

Bermello Ajamil & Partners, Inc

CITY OF COCONUT CREEK STATE ROAD 7 / SAMPLE ROAD BUSWAY / BUS TRANSFER STATION CONCEPT PLAN UNDER OVERPASS ALTERNATIVE



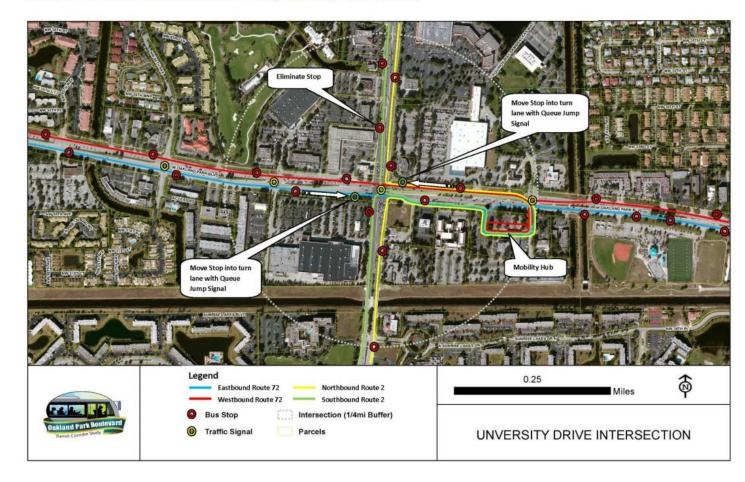
Northern Broward County Livability Study





Oakland Park Boulevard Transit Study

Figure 13: University Drive Intersection - Mobility Hub Transit Routing Study



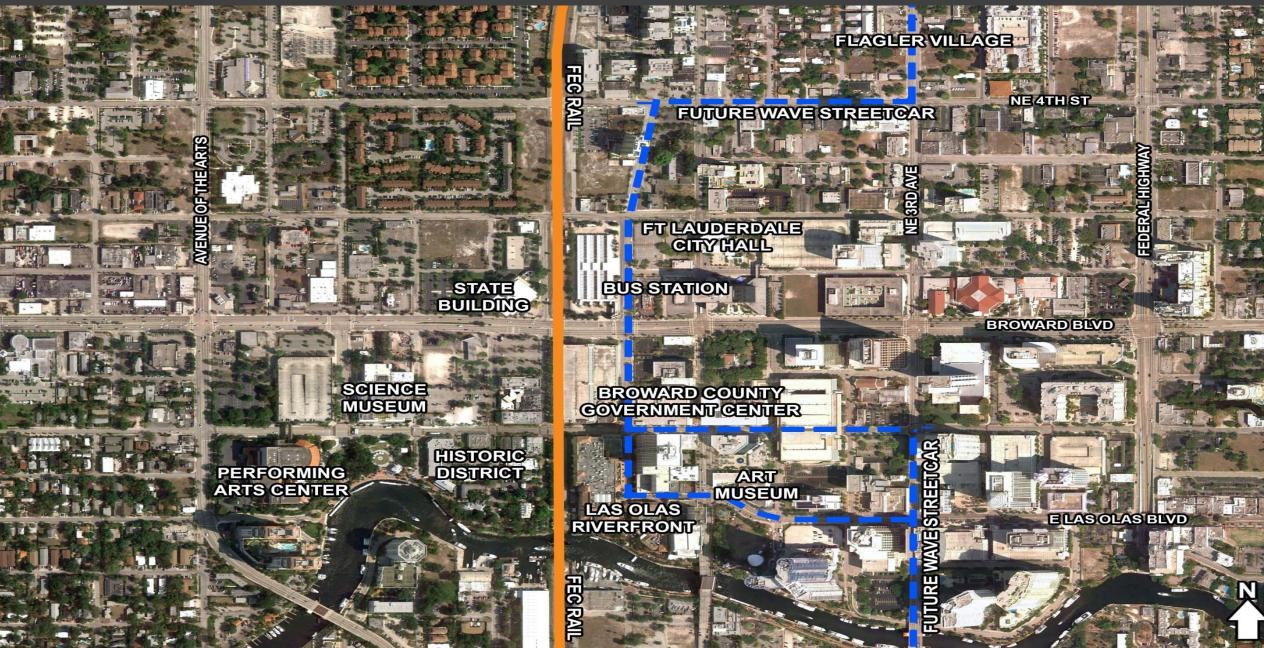


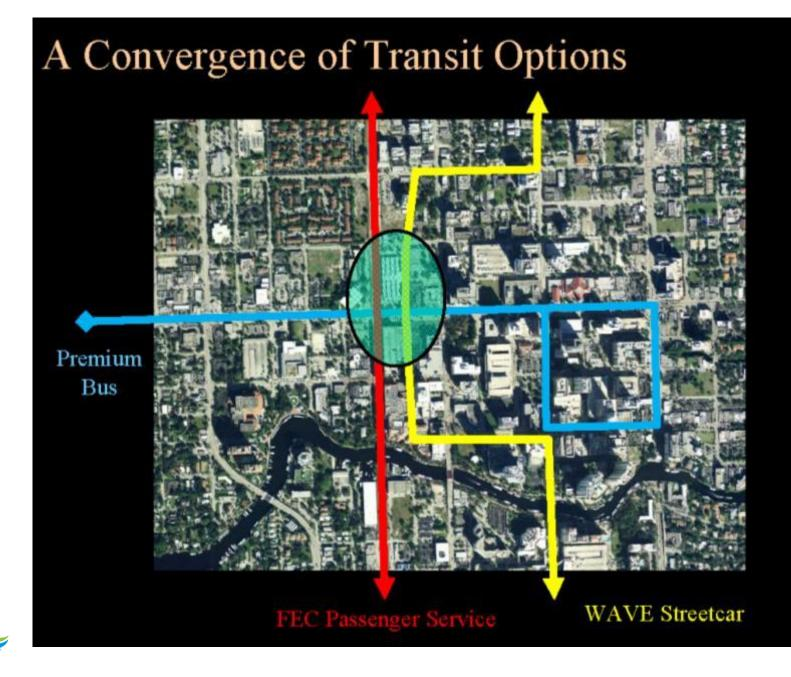
Oakland Park Boulevard Transit Study






FORT LAUDERDALE











Mobility Hubs











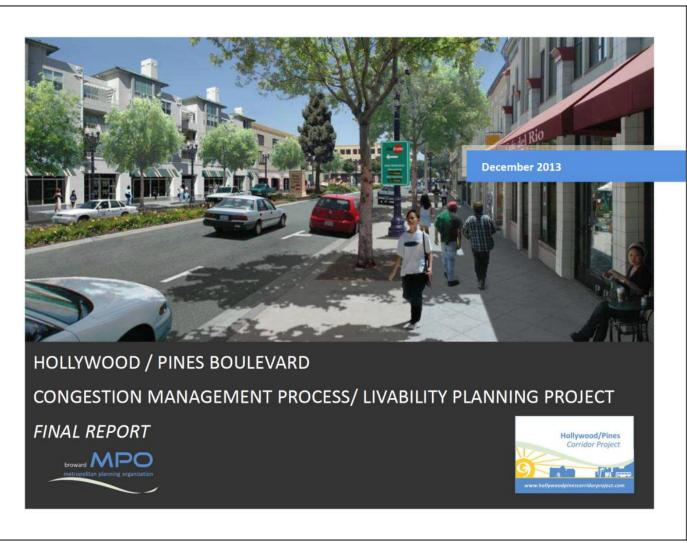






Figure 7-6: Hollywood Blvd & SR 7 - Proposed Master Plan



7-23

HOLLYWOOD/ PINES CORRIDOR PROJECT

Hollywood/Pines Corridor Project



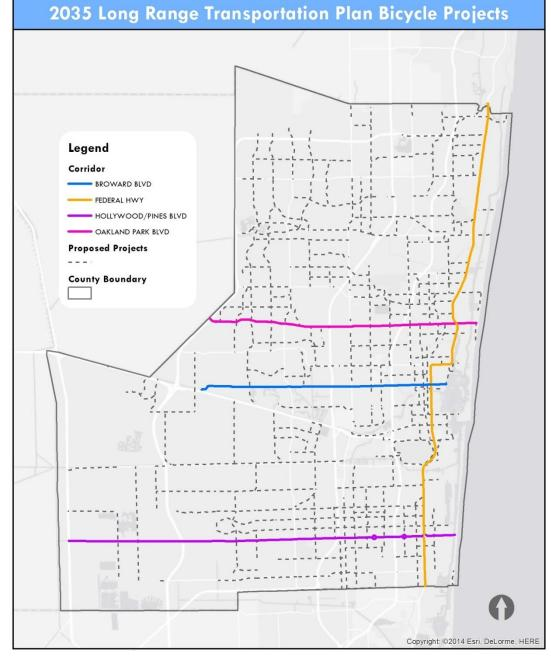






Pedestrian and Bicycle Networks

 Prioritization of Bicycle Projects along Transit Corridors





Pedestrian and Bicycle Networks

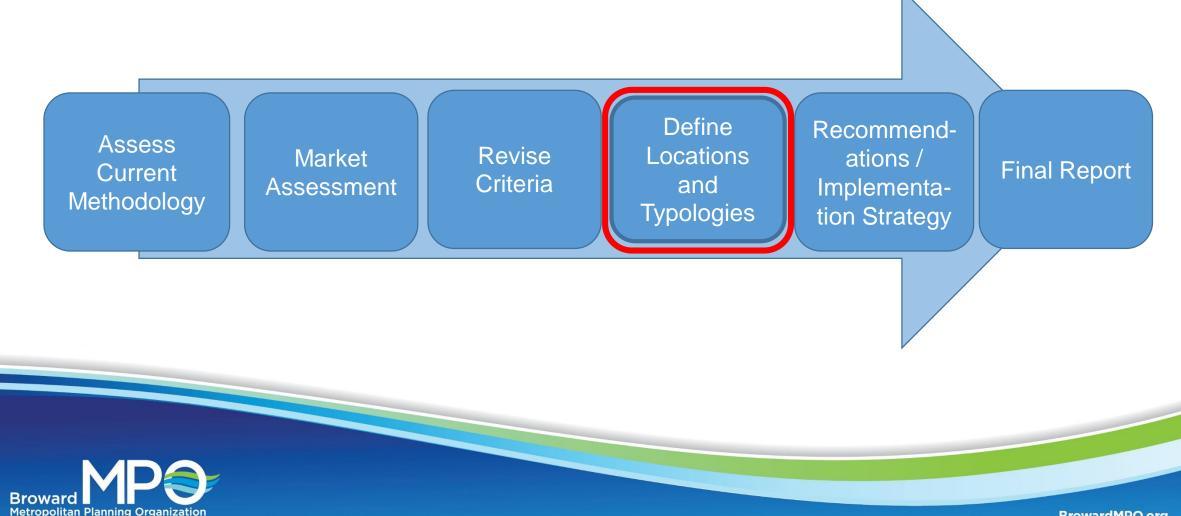
"... all pedestrian improvements located within onehalf mile and all bicycle improvements located within three miles of a public transportation stop or station shall have a de facto physical and functional relationship to public transportation."

Final Policy Statement on the Eligibility of Pedestrian and Bicycle Improvements Under Federal Transit Law

http://www.gpo.gov/fdsys/pkg/FR-2011-08-19/pdf/2011-21273.pdf



Revisit and Update Mobility Hubs Program



Corridor Improvements

- Make better use of existing rights-of-way
- Minimize the need for road widening







Corridor Improvements Traffic Flow Improvements:

- Traffic Signal Progression
- Intersection Improvements

Transit Service Improvements:

- Bus Transit Signal Priority
- Bus Queue Jump Lanes
- Bus Islands
- Bus Stop Upgrades

Bike/Pedestrian Improvements:

- Bike lane continuity
 - **Complete missing sidewalk links**







Contact Us

James Cromar Deputy Executive Director, Strategic Initiatives (954) 876-0038 <u>cromarj@browardmpo.org</u>



MEMBER UPDATES







THANK YOU!

- Any Final Questions?
- Next CSAC Meeting September 11, 2017
- Don't Forget to Visit the Complete Streets webpage at: <u>www.browardmpo.org/projects-studies/complete-streets</u>
- If you have any questions or comments, please contact Ricardo Gutierrez at 954.876.0044





