

Summit/Workshop November 9, 2017

Interchanges and Limited Access Highway System





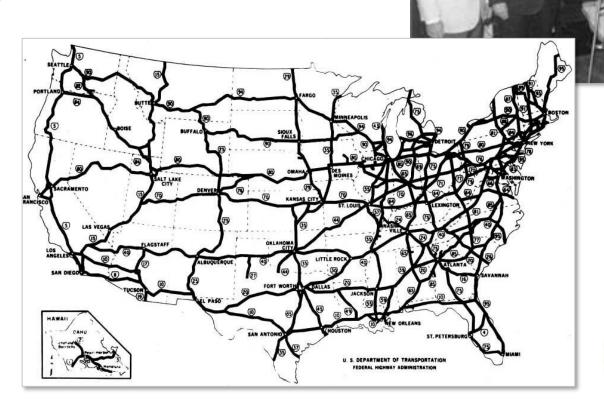


Major Broward Highway Systems Throughout the Decades (1950's to today)





- Eisenhower
 Interstate Highway
 System (FAHA
 1956)
- Florida Turnpike
 System (1957)









1950s - Florida's Turnpike Expansion

Miami terminus of the Sunshine State Parkway (Florida Turnpike) - Miami,

Florida. 1957.













• I-95 Miami to south **Broward**















• I-95 Broward












I-95 at Broward Boulevard



• I-75, I-595, Sawgrass Expressway













- Rebuild I-95 (HOV) throughout Broward County
- Tri-Rail service started (Traffic Control Mitigation for Interstate reconstruction)



I-95 at FLL









 Rebuild I-595 (595 Express)



I-595 at Florida's Turnpike

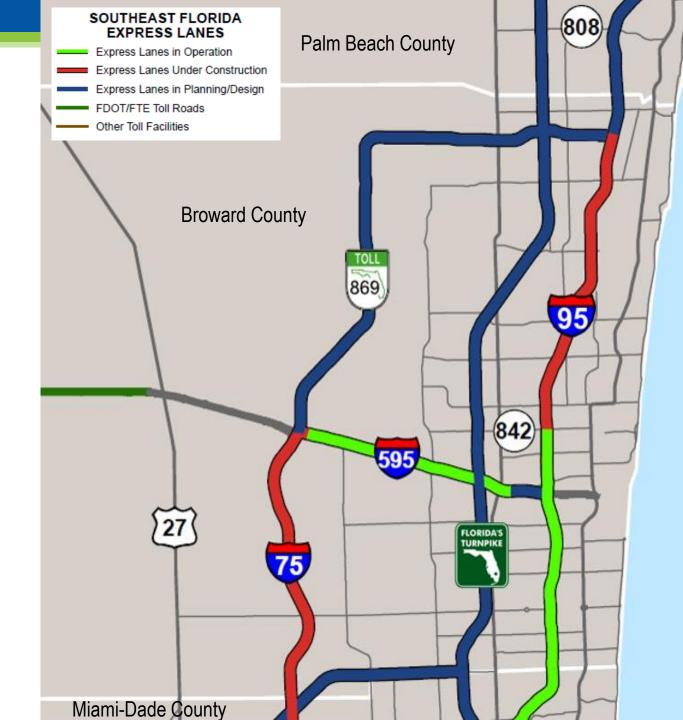




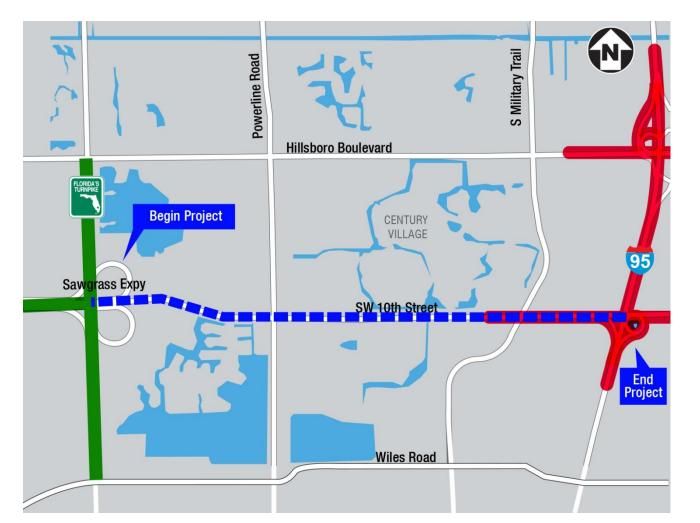
2010s and Beyond

South Florida Express
 Lanes Network (95 Express
 Phase 1 and 2 approved
 through Urban partnership
 Agreement in 2007)





SW 10th Connector





Three PD&E's One Vision



Interchanges



I-75/I-595/Sawgrass Expressway Interchange

System-to-System

- I-95 at I-595
- I-75/I-595/Sawgrass
 Expressway
- I-595/Florida's Turnpike
- Florida's Turnpike at Sawgrass Expressway
- I-95/SW 10th St (under Study)

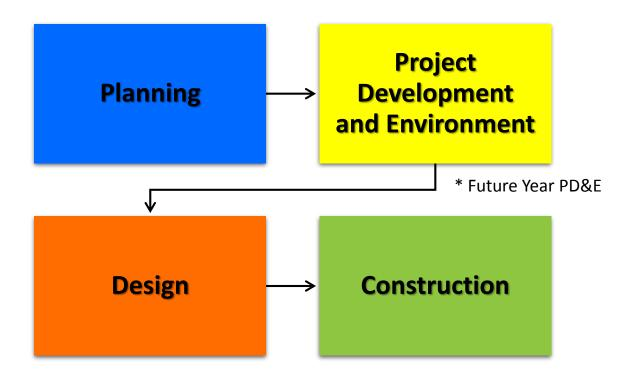


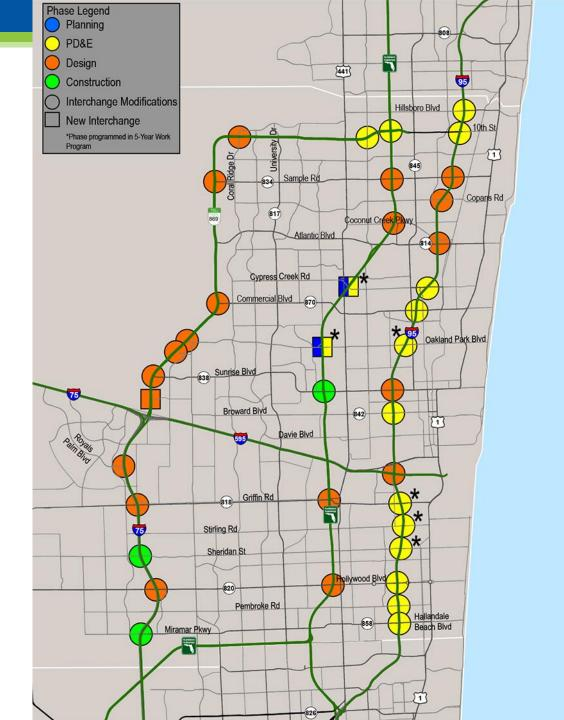






Service Interchanges Current Development Status





Service Interchanges

- Redesign of interchange ramps and nearby intersections
- Use of "innovative" design techniques







I-95 at Broward Blvd.



Interchange Evaluation Considerations



Project Cost



Social & Economic Environment



Cultural Environment



Natural Environment



Physical Environment



Traffic Operations & Safety




Express Lanes



Express Lanes

- Congestion Management Through Dynamic Tolling
- Efficient Use of Remaining Capacity





Provide Drivers with Travel Choices



Offer a More Predictable Travel
Time



Deliver a Long-Term Solution to Manage Congestion



Reduce Fuel Consumption



Decrease Air Pollution

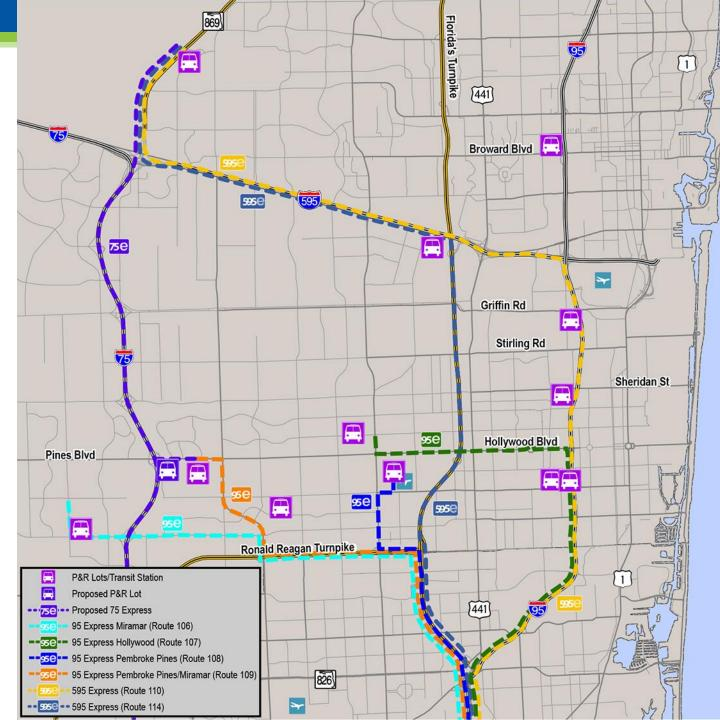


Provide Transit Options

Express Bus and P&R Program

- 95 Express
- 595 Express
- 75/Palmetto Express



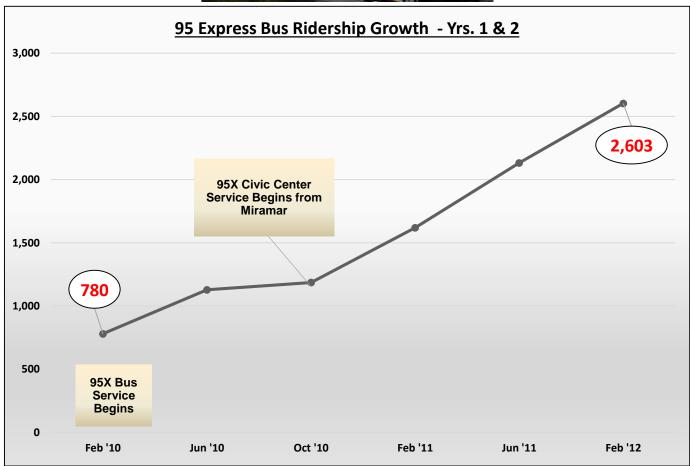


Express Bus and P&R Program

- In the first two years of service, ridership increased over 230%
- Total person throughput in the Express Lanes increased between 16 to 20%* during peak period

*I-95 monitoring report from 2012







Safety Considerations

- Use of 5' Spacing for Express Lane Markers ("Plastic Poles")
- Fall 2016 implementation 95 Express Phase 1 (downtown Miami to the Golden Glades):
 - Express Lane Marker replacement is down 92%
 - Lane Diving is down 87%
 - Crashes within facility are down 31%
 - Express Lanes volume has increased by 1.2%





Ramp Signaling

- Operational Technique to Control the Rate of Traffic Entering an Expressway
- Improves the Flow of Traffic Along Mainline System
- Real-Time Monitoring to Avoid Backups on the Entrance Ramps and Cross-Streets
- All Service Interchanges Hallandale Beach Blvd. to Linton Blvd. (95 Express Phase 3 Implementation)





Incident Management/Operations

- Road Rangers
- FHP Enforcements
- Regional Transportation
 Management Center Active
 Operations





What's Next/Future of Major Highways



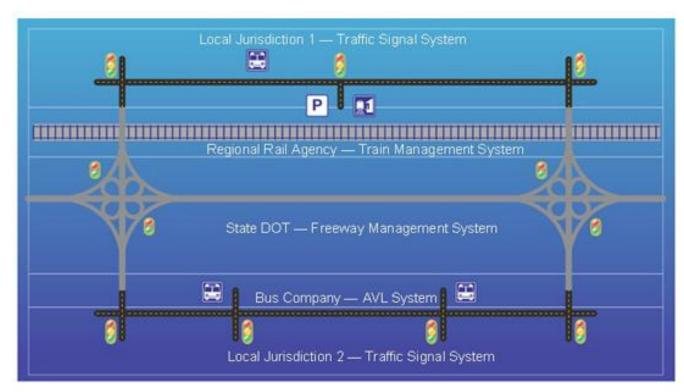
Integrated Corridor Management (ICM)

Freeway Management System

- Incident management
- Traveler information
- Managed lanes
- Ramp Signals
- ITS devices

Arterial Management System

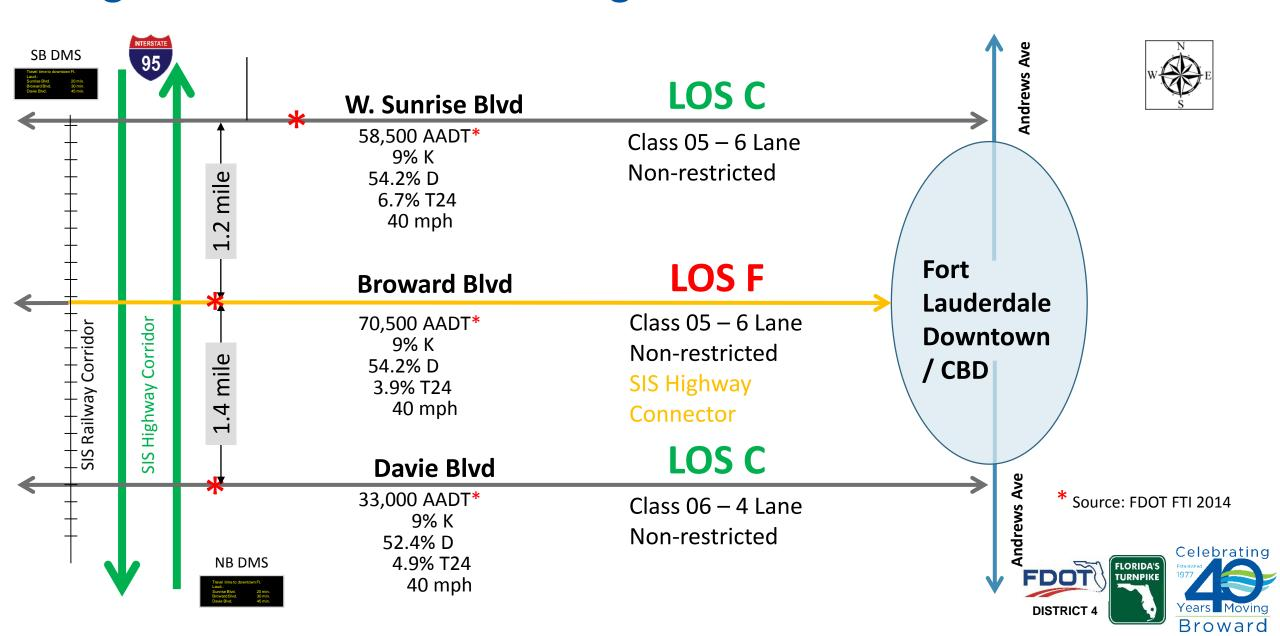
- Active Arterial Management
- Transit Signal Priority
- Queue Jump
- Pedestrian and Bicycle features
- Traveler Information
- Dynamic Signal Retiming
- Adaptive Traffic Control
- ATMS devices
- Rail Systems



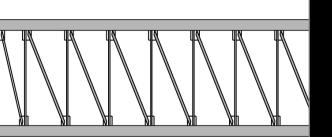
Vision: Transportation system is managed holistically as an integrated system



Integrated Corridor Management – Travel Time Info

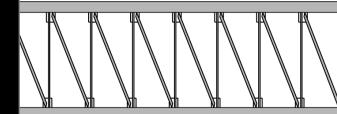


Integrated Corridor Management – Travel Time Info

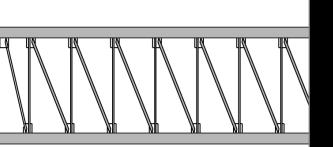


Travel time to downtown Ft. Lauderdale.:

Sunrise Blvd. 14 min. Broward Blvd. 22 min. Davie Blvd. 25 min.

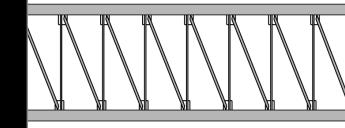


SB I-95 Dynamic Message Sign



Travel time to Ft. Lauderdale:

Davie Blvd. 17 min. Broward Blvd. 24 min. Sunrise Blvd. 26 min.





FDOT Connected/Autonomous Vehicle (CAV) Initiatives

- SunTrax CAV Test bed
- Driver Assisted Truck
 Platooning Pilot
- Miami International Airport Freight CAV Pilot





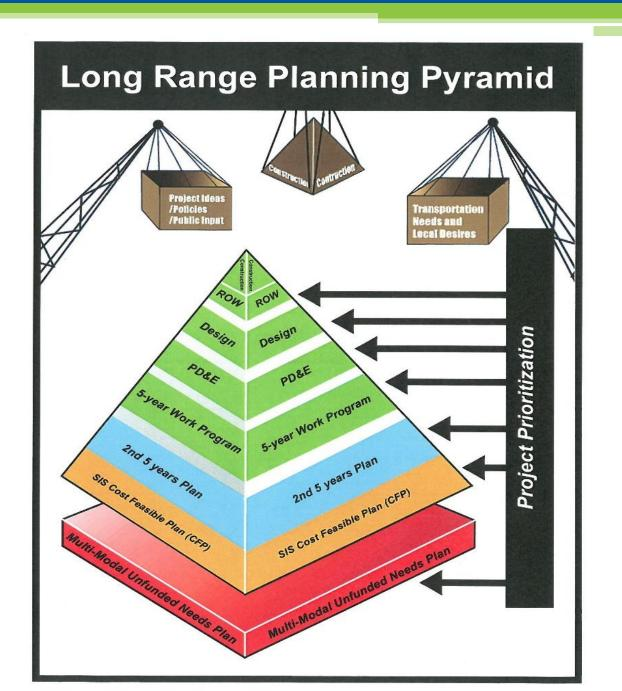




How can the MPO Board Help / Call to Action

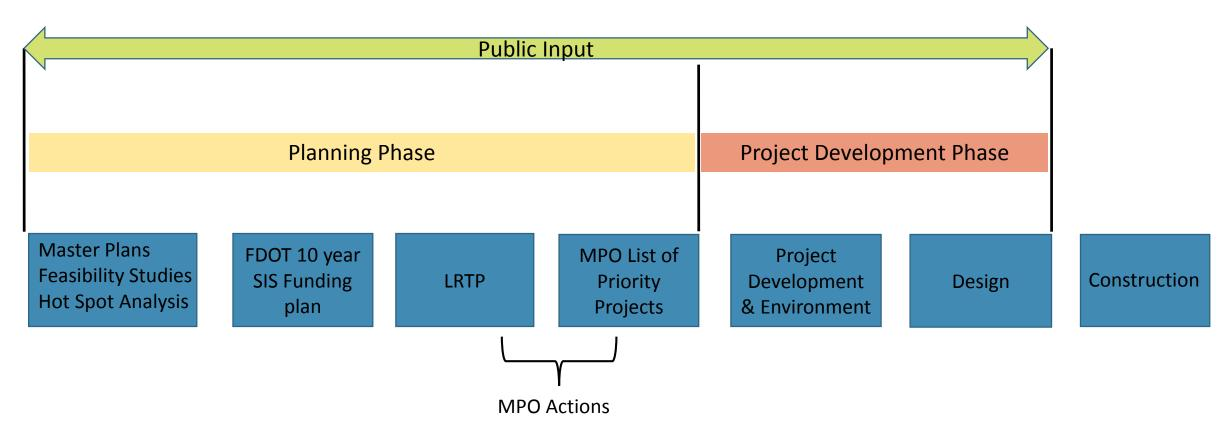


Project Planning and Development Process





Strategic Intermodal System (SIS) Planning and Programming Process



^{*}FDOT SIS plan included in LRTP by reference

Questions/Answers









