

Complete Streets Master Plan

December, 2017

Presented by: Stewart Robertson Kimley-Horn and Associates, Inc.

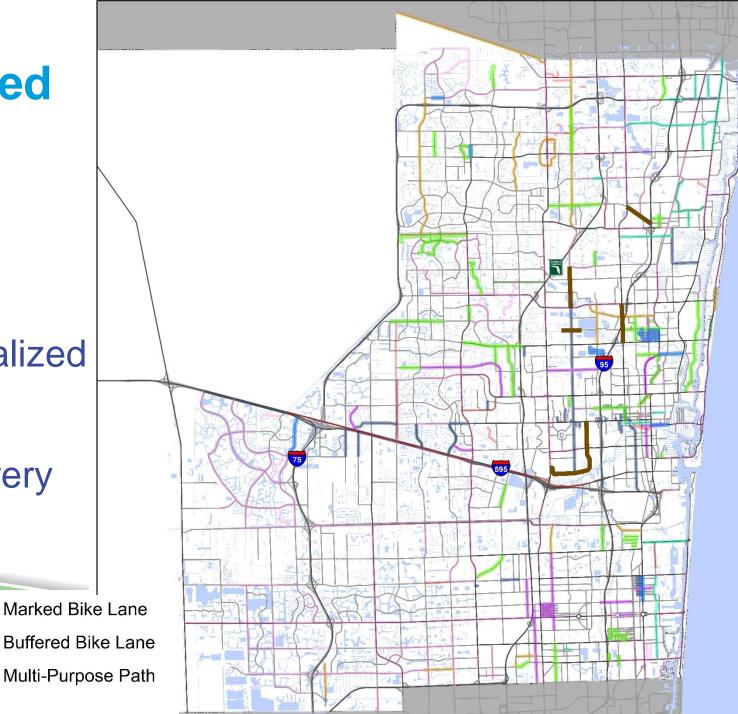


Existing Plus Committed

- Existing Bicycle Facilities
- Mobility Projects Phase 1-4
- Transportation Alternatives Program (TAP)
- Complete Streets/Other Localized Initiative Program (CSLIP)
- Transportation Investment Generating Economic Recovery (TIGER)

TIGER Projects	1
CSLIP Projects	1
TAP Projects	2

- Mobility Projects Phase 1 Mobility Projects Phase 2
 - Mobility Projects Phase 3
- Multi-Purpose Path
- Mobility Projects Phase 4



Demand Analysis

Composite Results

- Estimates propensity for walking and bicycling in Broward County
- Uses six inputs to estimate demand





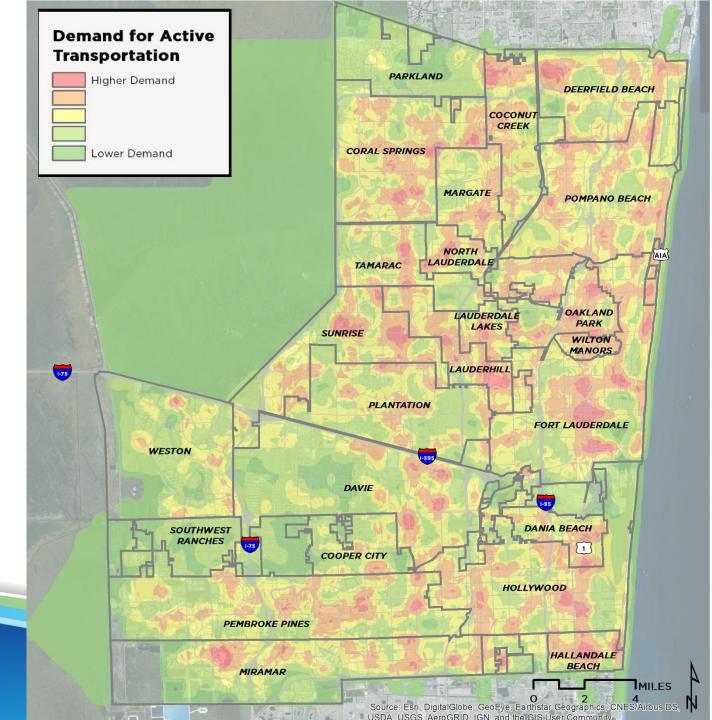
Demand Analysis Composite Results

 Pockets of demand throughout county

Broward

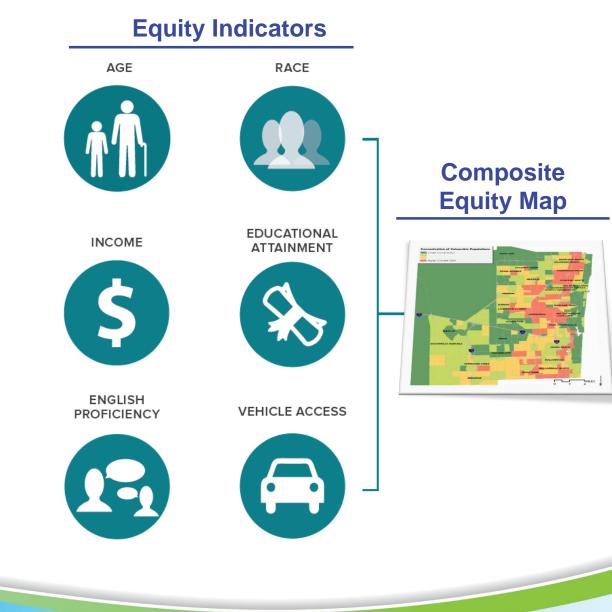
Metropolitan Planning Organization

• Hot spots range in size



Equity Analysis

- Identifies areas with concentration of *historically vulnerable populations*
- These populations tend to rely more on walking, bicycling and transit for more trips
- Uses *six indicators*

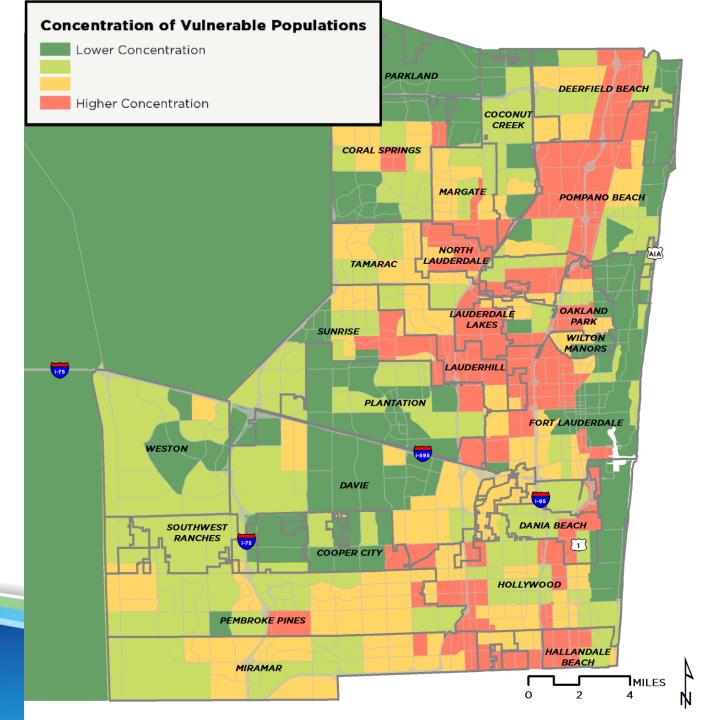




Equity Analysis

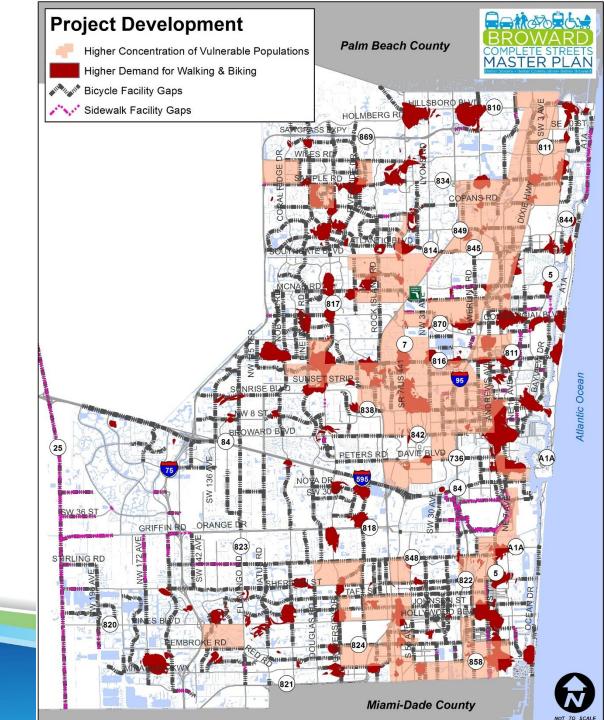
Composite Results

- 4-Tiered Scale
- Shows concentrations of historically vulnerable populations
- Identifies areas where more transportation investments may be needed





Project Development





Project Development

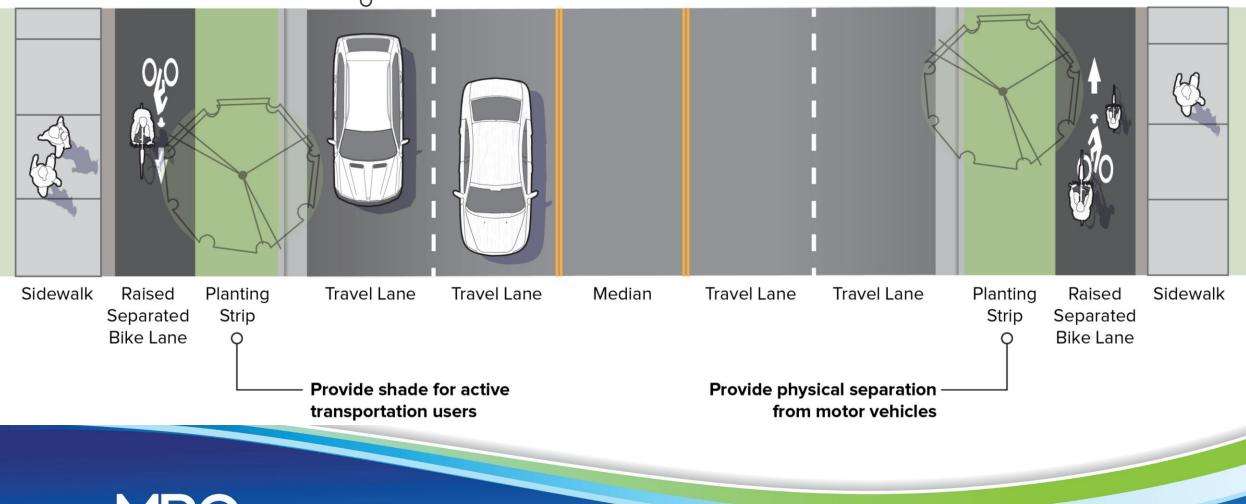
Bundle Projects → Complete Streets Projects





Major Roadway – Future Option

In constrained rights-of-way, lane configuration may require modification to accomodate planting strip, bikeway and sidewalk





Draft CS Master Plan Prioritization Criteria

 Consistent with the Goals and Objectives established in the Commitment 2040 LRTP

Move People

Create Jobs

Strengthen Communities



for Broward County



Draft CS Master Plan Prioritization Criteria

 Builds upon the format and content of the Complete Streets and other Localized Initiatives Program (CSLIP) Evaluation Criteria

people - create jobs - strengthen communities	CONNE	стіvітү	MOBILITY		SAFETY		ECONOMIC DEVELOPMENT	
COMPLETE STREETS	ACTIVITY CENTERS (1/2 mile buffer)	Connection to Existing Facility	TRAFFIC VOLUME/LANE (200ft buffer)	<u>TRANSIT</u> <u>BOARDINGS</u> (¹ ⁄4 mile buffer)	<u>Non-VEHICULAR</u> <u>CRASHES</u> (200ft buffer)	<u>VEHICULAR</u> <u>CRASHES</u> (200ft buffer)	Low Income Population (1/2 mile buffer)	EMPLOYMENT-POPULATION PROPORTION (1/2 mile buffer)
e.g., bike lane, sidewalk, transit shelter, etc.)	Projects analyzed and awarded points based on the total number of activity centers (per	Projects analyzed and award points based on its termini connection to an existing, like	Projects analyzed and awarded points based on traffic volume per lane within the buffer.	Projects analyzed and awarded points based on daily transit boardings	Projects analyzed and awarded points based on total number of pedestrian and	Projects analyzed and awarded pointed based on total vehicular crashes occurring	Projects analyzed and awarded points based on the percentage of the low income	Projects analyzed and awarded points based on the proportion of the total employment and population within the buffer area.
SAFETY & SECURITY (e.g., traffic calming, itersection reconfig., etc.)	Broward County data source) within the buffer.	facility. Staff may conduct field reviews to verify connections.		occurring within the buffer.	bicycle crashes occurring within the buffer during a five-year period.	within the buffer during a five-year time period.	population within the buffer.	
SUSTAINABILITY INITIATIVES (e.g., Mobility Hub, greenway, etc.)	Scale 50 points 3+ 50 points 1-2 30 points 0 10 points	Scale 2 sides 50 points 1 side 30 points 0 sides 10 points	$\frac{\text{Scale}}{10 - 50 \text{ points}}$	$\frac{Scale}{10 - 50 \text{ points}}$	$\frac{\text{Scale}}{10 - 50 \text{ points}}$	$\frac{\text{Scale}}{10 - 50 \text{ points}}$	$\frac{\text{Scale}}{10 - 50 \text{ points}}$	Scale 100:0 EmpPop. 10 point 90:10 EmpPop. 20 point 80:20 EmpPop. 30 point 70:30 EmpPop. 40 point 60:40 EmpPop. 50 point 50:50 EmpPop. 50 point 40:60 EmpPop. 50 point 30:70 EmpPop. 40 point
TECHNOLOGY ADVANCEMENTS (e.g., ITS, upgraded signalization, etc.)	<u>Data Source</u> Broward County (2013)	<u>Data Source</u> Field Review / Google Earth	Data Source Broward MPO (2013)	Data Source BCT and SFRTA (2014)	<u>Data Source</u> Signal Four, University of Florida (2012-2016)	<u>Data Source</u> Signal Four, University of Florida (2012-2016)	Data Source: ACS 2012, 5-year average (Census Block Group)	20:80 EmpPop. 30 point 10:90 EmpPop. 20 point 0:100 EmpPop. 10 point <u>Data Source</u> SERPM 7.0 (2010)
Type of Analysis	Summation Points, 10, 30, and 50, are awarded based on the total number of activity centers observed within the buffer area.	Discrete Points, 10, 30, and 50, are awarded based on the number of connections to existing, like facilities.	d number of projects. If projects have the same data value, the same rank is assigned. These ranks are then 'normalized' and points, between 10 and 50, are awarded.					



Draft CS Master Plan P	rioritization Criteria
Connectivity	 Activity Centers Walk Score High Density Land Areas
Mobility	Transit Boardings/AlightingsTraffic Counts
Safety	 Pedestrian/Bicycle Crashes Intersection/Crossing Density
Economic Development	 Equity – Concentration of Vulnerable Populations Equitable Healthography



Lane Elimination Coordination Progress

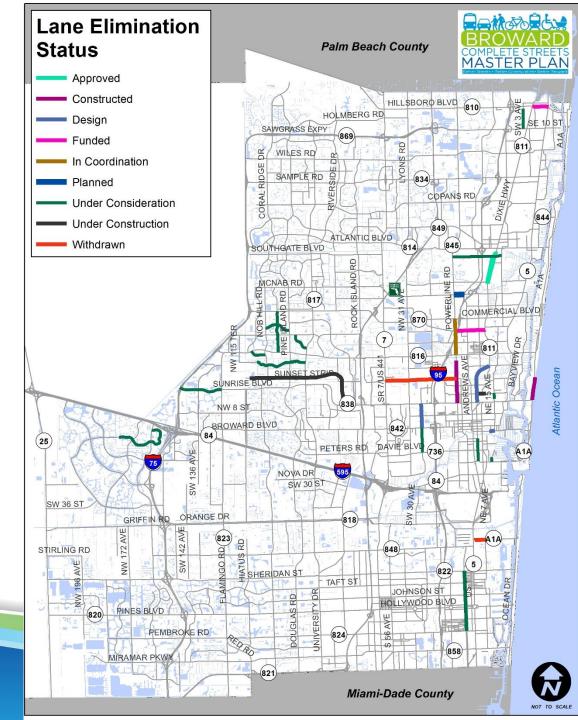
- Planned Projects Review
- Lane Elimination Map
- Lane Elimination Coordination
 ✓ Identified Coordination Entities
 Proximity Review-Updated
 - ✓ Lane Elimination Status Table
- Network analysis of impacts





Lane Elimination Research Results

City	Local Name	Begin Project Limits	End Project Limits	Lane Reconfig Desc	State Road #	Source	Lane Elimination Status	Active?	FM#
Dania Beach	Dania Beach Blvd	NE 1st Ave	Gulfstream Rd	6L to 4L	A1A	FDOT	Withdrawn	Inactive	437847.1
Deerfield Beach	SW MLK Jr. Ave/ SW 3rd Ave	SW 9th St	SW 1st St			Broward CS Master Plan- Research	Under Consideration	Active	
Deemelu Beach	Hillsboro Blvd	Dixie Hwy	US 1	6L to 4L	810	FDOT	Funded	Active	430602.1
	Birch Rd	Bayshore Dr	Vista Mar Dr			City of Fort Lauderdale	Under Consideration	Active	-
	NW 27th Ave	Broward Blvd	Sunrise Blvd			City of Fort Lauderdale	Under Consideration	Active	-
	NW 27th Ave	Davie Blvd	Broward Blvd			City of Fort Lauderdale	Design	Active	-
	Las Olas Blvd	SE 11th Ave	SE 15th Ave		-	City of Fort Lauderdale	Design	Active	-
	NE 13th St	NE 4th Ave	NE 9th Ave			City of Fort Lauderdale	Under Construction	Active	-
Fort Lauderdale	A1A	Oakland Park Blvd	Flamingo Rd	4L to 2L	A1A	City of Fort Lauderdale	Under Construction	Active	-
Foil Lauderdale	A1A	Sunrise Blvd	NE 18th Street	4L to 2L	A1A	City of Fort Lauderdale	Construction Complete	Active	-
	SE 3rd Ave	SE 17th St	SE 6th St			City of Fort Lauderdale	Under Consideration	Active	-
	Cypress Creek Rd	Powerline Rd	Andrews Ave			City of Fort Lauderdale	Planned	Active	-
	NE 15th Ave	NE 11th St	NE 13th St		-	City of Fort Lauderdale	Under Consideration	Active	-
	NW 19th St	State Road 7	Powerline Rd			City of Fort Lauderdale	Withdrawn	Active	-
	Cordova Rd	SE 15th St	SE 17th St		-	City of Fort Lauderdale	Under Consideration	Active	-
Fort Lauderdale / Wilton Manors	Powerline Rd	Sunrise Blvd	NW 29th St	4L to 2L	845	FDOT/City of Fort Lauderdale	Construction Complete	Active	428731.1
FOIL LAUGEIGAIE / WIILOIT MAILOIS	NE 4th Ave	Sunrise Blvd	NE 26th St		811	FDOT/City of Fort Lauderdale	Design	Active	431657.1
	N Dixie Hwy	Pembroke Rd	Sheridan St		•	Broward MPO	Under Consideration	Active	-
Hollywood	N 21st Ave	Pembroke Rd	Sheridan St		•	Broward MPO	Under Consideration	Active	-
	A1A	Hollywood Blvd	Sheridan St	4L to 2L	A1A	FDOT	Cancelled	Active	-
Lauderdale Lakes	NW 36th Terr	NW 29th St	Oakland Park Blvd			Broward CS Master Plan- Research	Under Consideration	Active	
Oakland Park	Powerline Rd	Oakland Park Blvd	Commercial Blvd		845	FDOT	In Coordination	Active	440746.3
Odkidi N Palk	Prospect Rd	Poweline Rd	Dixie Hwy			Broward MPO	Funded	Active	435925.1
Dompono Dopah	Dixie Hwy	McNab Rd	SW 2nd St		811	FDOT	Approved	Active	427011.2
Pompano Beach	Pompano Park Place	Cypress Rd	Powerline Rd			Broward MPO	Under Consideration	Active	-
	Joshlee Blvd	Oakland Park Blvd	Nob Hill Rd			Broward CS Master Plan- Research	Under Consideration	Active	
	New River Circle	Weston Rd	Weston Rd			Broward CS Master Plan- Research	Under Consideration	Active	
	Springtree Dr	NW 44th St	University Dr		1. .	Broward CS Master Plan- Research	Under Consideration	Active	
Sunrise	NW 94th Ave	Oakland Park Blvd	Commercial Blvd			Broward CS Master Plan- Research	Under Consideration	Active	
Sullinse	Sunrise Blvd	Sawgrass Expressv	Flamingo Rd		-	Broward CS Master Plan- Research	Under Consideration	Active	
	Sunrise Lakes Blvd	NW 105th Ln	University Dr			Broward CS Master Plan- Research	Under Consideration	Active	
	Springtree Lakes Dr	Nob Hill Rd	Pine Island			Broward CS Master Plan- Research	Under Consideration	Active	
	Sunset Strip	NW 109th Ave	Nob Hill Rd			Broward MPO	Under Construction	Active	438123.1
Weston	Saddle Club Rd	Lakeview Dr	Weston Rd			Broward CS Master Plan- Research	Under Consideration	Active	



Master Plan Outreach

- Provide opportunities for community input throughout the development of the Master Plan with an emphasis on obtaining input from hard to reach communities.
- Audience All of Broward County
 - Target Populations Broward County Municipal Services District, City of Lauderdale Lakes, City of North Lauderdale, City of Lauderhill, City of Pembroke Park, City of Miramar, City of Hallandale Beach, and City of West Park





Updates on Outreach Strategies

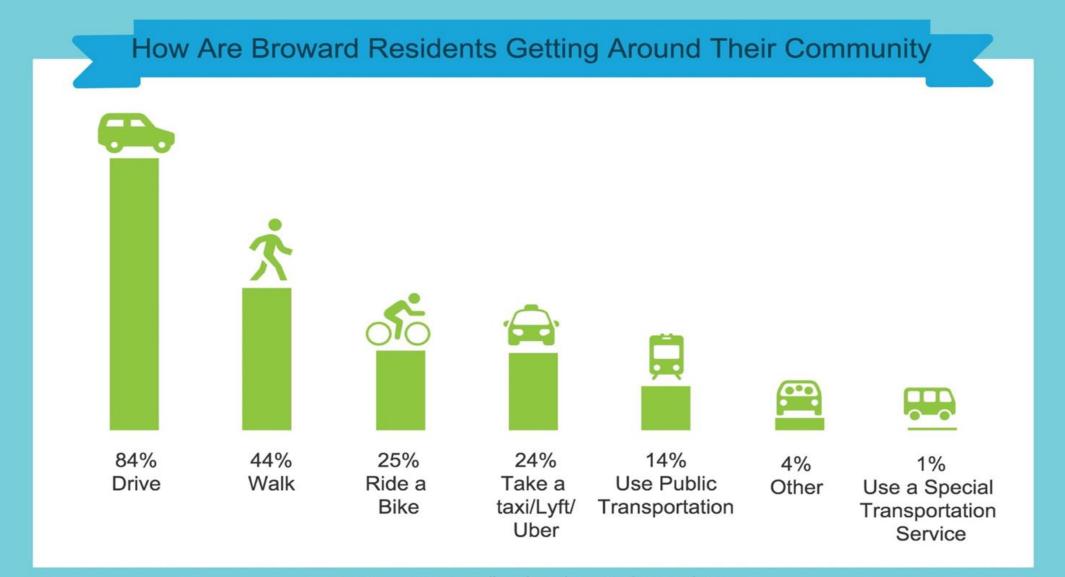
• High-Touch

- Focus Groups
 - Lauderdale Lakes October 25, 2017
 - Dania Beach October 26, 2017
 - Discussed how participants preferred to get around their neighborhood, the places they like to go and what they think about the traffic, walking, riding a bike, or taking transit in their neighborhood

One-on-One Interactions

- Conducted 100 interactions with Broward residents to promote survey and provide Complete Streets education
- 64 participated in the paper survey





Survey participants are allowed to select more than one choice.



Next Steps...

- Refine project needs development
- Apply criteria to rank projects
- Develop draft Master Plan for March, 2018 MPO Board Meeting



